

# Siskiyou County Planning Commission Staff Report November 16, 2022

# Old Business: Agenda Item Number 1 Kidder Creek Orchard Camp Zone Change (Z-14-01) and Use Permit (UP-11-15)

Applicant:	Kidder Creek Orchard Camp, Inc.
Property Owners:	Kidder Creek Orchard Camp, Inc 2700 South Kidder Creek Road Etna, CA 96027
Representatives:	Tim Lloyd 2700 South Kidder Creek Road Etna, CA 96027
Project Summary	The applicant is requesting approval of the following:
	<ul> <li>A Zone Change to rezone approximately 170 acres from Timber Production (TPZ) to Rural Residential.</li> </ul>
	• A Use Permit to increase the allowable occupancy at the camp from 165 guests to a total occupancy of 844, increase the physical size of the camp from 333 to 580 acres, and allow for additional structures and recreational features, including a pond, and ancillary facilities. It is anticipated that the expansion would occur over a twenty-year period.
Location:	The Project site is located on 580-acres at the west end of South Kidder Creek Road, approximately 2 miles west of State Highway 3, south of the community of Greenview in the Scott Valley; T42N, R10W, portions of Sections 1 and 2; T43N, R10W, portions of Sections 35 and 36, Mount Diablo Baseline and Meridian (Latitude 41°31'45.00"N, Longitude 122°57'08.00"W); (Assessor Parcel Numbers (APNs) 025-370-040 and 380; 024-440-140, 150, 310, 320 and 330; 024-450-390, 400 and 590).
General Plan:	Soils: Erosion Hazard; Wildfire Hazard; Soils: Severe Septic Tank Limitations; Slope; Flood Hazard; Surface Hydrology; Wildfire Hazard; Woodland Productivity; and Composite Overall Policies.
Scott Valley Area Plan:	Prime Agricultural Land (portion), Excessive Slope (portion), and Non- Resource Area
Current Zoning:	Timber Production (TPZ), Prime Agricultural (AG-1), and Rural Residential (R-R)
Proposed Zoning:	Rural Residential (R-R)

#### Exhibits:

### A. Draft Resolution PC 2022-018

A-1. Notations and Recommended Conditions of Approval

- A-2. Recommended Findings
- A-3. Facts and Findings (CEQA)
- B. Final Environmental Impact Report (EIR)
- C. Public Hearing Notices and Notice of Availability (NOA)
- D. Comments

# Background

## Prior Approvals

The existing camp was permitted by three separate Use Permit approvals beginning in 1976. Use Permits were approved in 1977 (UP-76-39), 1985 (UP-85-37), and 1996 (UP-95-12). The 1996 Use Permit approved the current occupancy capacity of 165 guests, a maximum annual occupancy of 3,340, with an on-site parking limitation of 215 vehicles, and an average daily traffic volume of 131 vehicles. Mitigated Negative Declarations were prepared for the 1985 Use Permit (SCH# 1985110397) and for the 1996 Use Permit (SCH# 1996103658) project approvals. The camp also obtained approval on December 5, 1979, for a Use Permit (UP-68-79) for a 2.3' x 3' (6.9 square feet) directional sign to be placed at the State Highway 3/South Kidder Creek intersection. A Negative Declaration was prepared and adopted for the project (SCH# 79110922).

## Existing Conditions

The existing Kidder Creek Orchard Camp (KCOC) occupies approximately 333 acres. The property has been used for residential programs for more than 40 years, and continues to be operated by Scott Valley residents, both paid and volunteer, with seasonal staff hired locally and outside the area. Elevations at the site range from approximately 3,000 to 3,950 feet. In addition to Kidder Creek, which traverses the northwesterly portion of the site, a number of seasonal waterways and the Barker Irrigation Ditch traverse the site. The low elevation areas include a meadow with some jurisdictional wetlands and an apple orchard. Upland areas are generally forested with conifers, interspersed with oak trees. Natural habitats include riparian woodlands, cobbly/sandy riverbanks, wet meadows, mixed conifer forests, and oak woodlands. Surrounding land uses include timber production and open space to the south and west, and vacant lands and rural residential uses to the north and east. Kidder Creek traverses the northwesterly portion of the site for approximately 2,200 feet.

### Proposed Project Summary

The project consists of a proposed rezone of approximately 170 acres and a proposed use permit to increase the capacity of the existing organized camp. The rezone would reclassify 170 acres from Timberland Production District (TPZ) to Rural Residential Agricultural, 40-acre minimum parcel size (R-R-B-40). The use permit application is to increase the allowable occupancy at the camp from 165 guests to a total occupancy of 844 (guests, staff, and volunteers), increase the physical size of the camp from 333 acres to 580 acres, and add a number of structures, recreation features, including a second pond and ancillary facilities. The proposed expansion is expected to occur over a twenty-year period. South Kidder Creek Road would continue to provide primary access to the site. Secondary emergency access would be from Patterson Creek Road and access easements to the south and east of the project site.

This project also includes a revocation of the previous use permits to consolidate all the approved uses into a single use permit and Environmental Impact Report (EIR). Therefore, all existing use permit conditions of approval and all previously adopted mitigation measures, are proposed for the new use permit where necessary. Conditions of approval and mitigation measures that are no longer necessary, have been complied with, or would be satisfied/fulfilled with new conditions of approval or mitigation measures may be eliminated. Should the proposed zone change (Z-14-01) and/or use permit (UP-11-15) not be approved, the existing use permit approvals and mitigation measures would not be revoked and would continue to be effective.

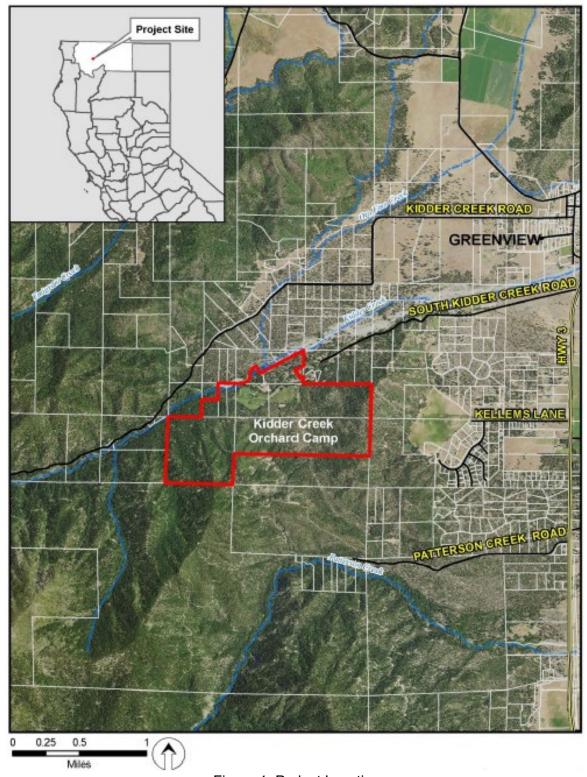


Figure 1: Project Location

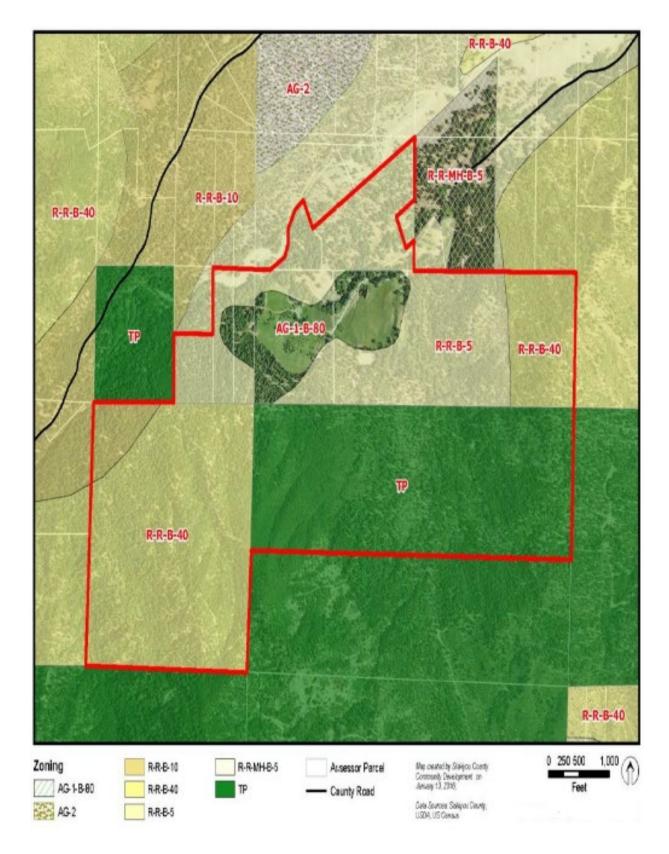


Figure 2: Zoning Map

# Analysis

## General Plan and Scott Valley Area Plan (SVAP) Consistency

The Land Use Element of the Siskiyou County General Plan identifies the project site as being within the mapped resource overlay area for Soils: Erosion Hazard; Wildfire Hazard; Soils: Severe Septic Tank Limitations; Slope; Flood Hazard; Surface Hydrology; Wildfire Hazard; and Woodland Productivity. Planning staff has identified that Composite Overall Policies 41.3(a), 41.3(c), 41.3(e), 41.3(f), 41.5, 41.6, 41.7, 41.8, 41.9, 41.10, 41.12, 41.13, 41.18, and 41.19(b) apply to the proposed project.

A portion of the project site, mainly consisting of the flat meadow and orchard areas, is designated as Prime Agricultural Land, as shown on the Scott Valley Area Plan Natural Resources Map 3. Kidder Creek Orchard Camp predates both the Scott Valley Area Plan and the current General Plan. The proposed expansion of the camp does not include any structures or other permanent type uses on those areas designated as Prime Agricultural Land. This area has been used for passive recreational uses in the past and will continue to be used for similar uses. The project would not conflict with applicable plans that have jurisdiction over the project area. Consistent with the applicable County land use and Scott Valley Area Plan policies, the project is an organized camp, compatible with adjacent land uses.

Staff has conducted a detailed analysis of each of the required findings and found that the proposed project is consistent with the applicable General Plan policies governing the subject site. Additionally, the use of the property, is compatible with the surrounding land uses, would have adequate roadway access for transportation and public health and safety provisions, and would not create significant environmental impacts to on- or off-site resources. The recommended findings are detailed in the General Plan Consistency Findings section of Exhibit A-2 attached to this staff report and are submitted for the Commission's review, consideration, and approval.

## Zoning Consistency

In concert with the General Plan and Scott Valley Area Plan, the Siskiyou County Code establishes zoning districts within the County and specifies allowable uses and development standards for each district. Under state law, each jurisdiction's zoning must be consistent with its general plan. The area of the project site currently zoned TPZ is proposed to be changed to Rural Residential Agricultural, 40-acre minimum parcel size (R-R-B-40). Pursuant to Section 10-6.4802 of the Siskiyou County Code, the R-R-B-40 district permits single-family dwellings and residential accessory structures and uses. Existing zoning on the rest of the project site is Prime Agricultural District, 80 acre-minimum parcel size (AG-1-B-80); Rural Residential Agricultural, 5- acre minimum parcel size (R-R-B-5), Rural Residential Agricultural, 40-acre minimum parcel size (R-R-B-40).

Siskiyou County Code (SCC) Section 10-6.1502(c) allows for recreational facilities in any zoning district upon approval of a conditional use permit. In addition to the zone change described in the previous paragraph, the applicant is requesting a use permit, pursuant to SCC Section 10- 6.1502(c) and 10- 6.1201 et seq. to expand occupancy, acreage and additional structures for recreational use of the property.

Based on staff's analysis of the proposed use, staff believes that the necessary findings can be made for the approval of this application.

# Discussion

The information below describes the various existing and new features of the Proposed Project:

- 1. Main Entrance The entrance to the camp will remain in the same location.
- Welcome Center and Dining facility New arrivals will be directed to the Welcome Center where the registration and administrative offices will be located along with a gift shop and infirmary. The new Dining facility would be adjacent to the Offices and situated to overlook the new Pond and Recreation area.
- 3. Small Pond and Recreation Area The existing areas would expand to include a new snack shack, a new restroom, and a recreation room.
- 4. Large Pond & Recreation area This new seven-acre pond would be built in the existing Sawmill and storage area. The source of water for supplying this pond will not change from the current source providing water to the existing pond. Along with the new pond, additional water toys and non-motorized vessels such as kayaks and canoes will also be enjoyed.
- 5. Perimeter Road This design allows all traffic to be on the perimeter of the camps activities, eliminating crossover of pedestrian and vehicle traffic.
- 6. The Pines This new area will handle the traditional camp programs currently running at Timberline and will accommodate week-long programs during the summer and weekend and weekend programs during the spring and fall. These cabins will be suitable for all season use.
- Ranch Camp The existing program will be moved to a new, larger location closer to the camp entrance. These cabins will accommodate week-long programs during the summer and weeklong & weekend programs during the spring and fall. These cabins will be suitable for all season use.
- 8. Equestrian Area The existing equestrian area will move to a new location with expanded facilities that will allow for all-season use and would include an enclosed Arena and educational building.
- 9. Base Camp These camps have a basic campground layout with a centralized restroom and shower facility and an outdoor, covered but open dining pavilion. Campers will sleep on the ground in sleeping bags.
- 10. High Adventure Camps These have very simple sleeping structures, with a centralized restroom and shower facility and an outdoor, covered but open dining pavilion. Sleeping structures could be tent platforms or an open-sided, framed structure with a simple roof.
- 11. RV Areas These areas are not open to the public and would be used by individuals or groups working at the camp, and individuals or groups helping with or involved in a program.
- 12. Staff Housing and Retreat Centers The primary purpose during the summer would be housing for summer staff. During the spring & fall these structures would be used for adult retreat housing, usually on weekends.

- 13. Staff/Guest Houses Currently the camp has five homes on the property. These include the Warken home, the Orchard House, Cedar Lodge, Creekside and the Jones home. They are to be used throughout the year by staff and guests.
- 14. Staff Residence Two of the current residences are included with the homes listed above, the Warken and Jones homes, and one more would be added in the future.
- 15. Adult Retreat Centers These will be used year-round and would accommodate guests staying two to six days. These cabins are suitable for all season use.
- 16. Worship Pavilion located on a remote and secluded hill with a panoramic view, this structure would be an open sided, covered pavilion.
- 17. Recreation Areas These areas are set apart for future development of recreational activities.
- 18. Maintenance Facility This new area will include a maintenance shop with equipment and storage facilities.
- 19. Amphitheatre These areas are designed for large group meetings and situated where there is a nice view and where the sound can be projected into a hillside with a large amount of vegetation to absorb noise.
- 20. Picnic Area/Park This new area would be situated between the new Dining facility and the existing pond and recreation area. Designed for large groups, it would be utilized by the camp programs and for community and special events.
- 21. Greenbelt Designated to allow for large open spaces in the center part of the camp to protect and preserve the natural beauty of the site.
- 22. Sawmill/Storage Area The existing sawmill and lumber storage area would be relocated to allow for the development of the new pond.
- 23. Water Storage Tanks Additional water storage to accommodate the camps expansion would enlarge the existing storage tanks and add a secondary location.

Proposed routine camp activities and uses include a horse riding/equestrian area, archery course, target range, zipline, ropes courses, a paintball course, mountain biking, waterslide and water activities. Off-site activities include hiking, camping, horse-packing, rock climbing, river rafting, swimming, mountain biking and horseback riding on and off national forest lands.

### August 17, 2022, Planning Commission meeting

The proposed project was presented to the Commission at the August 17, 2022, meeting. Due to the longevity of this project and due to the high level of controversy, staff presented this item for discussion and to allow for the public to provide comment. During this meeting, staff presented the proposed project and answered any questions related to the project from the Commission, as well as answered questions from the public. Requests for additional information from the Commission include:

- Ask CDFW on clarification on whether or not an LSA permit is needed.
- Address fire concerns.
- Address secondary access concerns.
- Confirm if 'recreation' is explicitly spelled out in the Scott River Adjudication Decree.

- Confirm on whether or not the 2018 comment letter from Cal Fire is still satisfactory.
- Revising Condition of Approval #17 to be under the authority of the local fire department.

## **Environmental Review**

On September 9, 2016, the Kidder Creek Orchard Camp Zone Change (Z-14-01) and Use Permit (UP-11-15) Draft Initial Study/Mitigated Negative Declaration (IS/MND, State Clearinghouse (SCH)#2016092016) was circulated by the County for a 30-day public review period.

CEQA Guidelines Section 15204 recommends that in reviewing negative declarations, persons and public agencies should focus on the proposed finding that the project will not have a significant effect on the environment. If persons and public agencies believe that the project may have a significant effect, they should: (1) Identify the specific effect, (2) Explain why they believe the effect would occur, and (3) Explain why they believe the effect would be significant. Reviewers should explain the basis for their comments, and should submit data or references offering facts, reasonable assumptions based on facts, or expert opinion supported by facts in support of the comments. Pursuant to State CEQA Guidelines § 15064, an effect shall not be considered significant in the absence of substantial evidence supporting such a conclusion.

The County received a number of letters and post cards commenting on the IS/MND. The comments were both for and against the Proposed Project. While many of the comments did not raise concerns with the adequacy of the environmental analysis, there were a number that raised environmental concerns. These comments fall into the following general categories:

- Agriculture: Loss of timber resources
- Hazards: Wildland fires
- Noise: Construction noise and project noise
- Traffic: Emergency access, roadway safety, and traffic increase
- Water: Water quality, stream diversion, and water allocation usage

As a result of comments on the Draft IS/MND, the County determined that an EIR level of analysis was required for specific impact areas. Those areas include agriculture (project and cumulative), hazards (project and cumulative), noise (project and cumulative), traffic (project and cumulative), and water (project and cumulative). These impact areas are the subject of this EIR. All other impact analysis areas defined in Appendix G of the CEQA Guidelines and analyzed in the 2016 Draft IS/MND will not be included in this EIR. However, all mitigation measures identified in these sections, as shown below, will be included as mitigation in this EIR and in the Mitigation Monitoring and Reporting Program (MMRP).

In accordance with CEQA Guidelines § 15082, the County prepared a Notice of Preparation (NOP) of an EIR for the Proposed Project that was distributed to responsible agencies and the public for a 30day comment period, beginning on August 31, 2018, and concluding on September 29, 2018. One public scoping meeting was held on September 13, 2018, at the Fort Jones Town Hall in order to receive additional comments and input from the public as to the scope and content of the EIR. Comments received in response to the NOP were considered during preparation of the DEIR.

The Draft EIR (Draft EIR) was released for public and agency review on August 7, 2019, with the review period set to end on September 20, 2019. The DEIR contains a description of the Project, description of the environmental setting, identification of Project impacts, and mitigation measures for impacts found to be significant, as well as an analysis of Project alternatives. The Draft EIR was provided to interested public agencies and the public and was made available for review at the County offices and on the County's website.

The County received a large number of public comment letters and postcards on the DEIR. The County determined that some of the comments received on the DEIR required further analysis of the Project's potential impact to specific resource areas. As such, in accordance with Section 15088.5 of the CEQA Guidelines, the County determined that the new information brought to light by this analysis merits recirculation of portions of the DEIR. As defined under CEQA Guidelines Section 15088.5(c), "If the revision is limited to a few chapters or portions of the EIR, the lead agency need only recirculate the chapters or portions that have been modified". Therefore, only those portions related to wildfires, hydrology and water quality, and noise were revised and included in the Partial Recirculated DEIR.

The Partial Recirculated Draft EIR was released for public and agency review on April 5, 2022, with the review period set to end on June 20, 2022. The 2nd Partial Recirculated DEIR was completed to address an unintentional error in traffic average daily trips (ADT) provided in the original and the updated Environmental Noise Assessment for the Proposed Project. The original 2017 noise assessment as well as the 2021 updated noise assessment used traffic ADTs of 1,067. This error in ADTs was commented on in a letter commenting on the DEIR. However, the comment was not discerned until after the Partial Recirculated DEIR was circulated for public review. The actual ADT for the Project is 1,448. As such, the 2nd Partial Recirculated DEIR has been completed to address this increase in traffic ADTs. All other sections of the DEIR use 1,448 ADTs to evaluate the potential for impact to the environment. Therefore, only those section of the DEIR which are affected by the incorrect ADT count, Section 3.4 Noise and Section 4.0 Alternatives, were recirculated as a part of this 2nd Partial Recirculated DEIR. The 2<sup>nd</sup> Partial Recirculated Draft EIR was released for public and agency review on June 23, 2022, with the review period set to end on August 8, 2022.

The County received 237 comment letters from interest groups, government agencies, and the public regarding the Draft EIR, and 57 comment letters on the on the Partial Recirculated Draft EIR and 2nd Partial Recirculated Draft EIR.

CEQA Guidelines Section 15091 requires the County make certain findings for each significant environmental impact identified in an IS/MND or EIR. Except for traffic-related noise, all of the significant impacts of the project will be mitigated, consistent with the following Finding: "Changes or alterations have been required in, or incorporated not, the project which avoid or substantially lessen the significant environmental effect as identified in the final EIR".

Below is a summary of the Mitigated Measures that have been or will be incorporated as part of the project for each of the identified significant impacts:

Environmental Issue Area	Significance Before Mitigation	Mitigation Measure	Significance After Mitigation
Hazards and Hazardous Materials: Wildland Fire Hazards	Significant	MM 8.1 Prior to the initiation of construction habitable structures for the Proposed Project, the emergency access road will be developed by the Project and approved as to form and function by the California Department of Forest and Fire Protection (CAL FIRE) and the Siskiyou County Public Works Department. Additionally, all CAL FIRE required improvements to existing Project roadways shall be implemented. These roadways and the new access roadway shall be maintained by the Project, verified for compliance of the CAL FIRE roadway safety requirements at the start of each Kidder Creek Orchard Camp recreation season by a CAL FIRE approved wildfire expert, and re-approved on an annual basis or as the County and CAL FIRE determines necessary.	Less than Significant
Hazards and Hazardous Materials: Flooding as a Result of the Failure of a Levee or Dam	Significant	<ul> <li>MM 9.1 Prior to any land disturbance activities associated with the construction of the proposed seven-acre pond, the following shall be completed:</li> <li>1) If the dam necessary to impound the proposed pond is subject to Department of Water Resources, Division of Safety of Dams jurisdiction, proof of full compliance with the required permitting and plan approval shall be provided to the Siskiyou County Community Development Department – Planning Division; or</li> <li>2) f the dam necessary to impound the proposed pond is not subject to the Department of Water Resources, Division of Safety of Dams jurisdiction, the applicant shall submit plans to the County, stamped by a qualified engineer registered in the State of California, detailing the structural design of the dam. The County will review and approve said plans to ensure that the proposed dam is structurally adequate and is not a hazard. The applicant shall be responsible for paying all costs associated with the County's review of said plans. The County retains the right to hire a third-party engineering firm to review the required plans.</li> <li>3) Consultation with the State Water Resources Control Board Division of Water Rights to determine if any changes to the existing water rights or any permitting is required for the filling of the pond. If revised water rights and permits are required, proof of full compliance with the required permitting and plan approval shall be provided to the Siskiyou County Community Development Department – Planning Division. All consultation and resulting requirements with the SWRCB shall be provided to the California Department of Fish and Wildlife – Region 1.</li> </ul>	Less than Significant
Air Quality: Expose sensitive receptors to substantial	Significant	MM 3.1: Prior to construction activities, the project applicant shall submit a Dust Control Plan to the Siskiyou County Air Pollution Control District (SCAPCD). This plan shall ensure that adequate dust controls are implemented during all phases of project construction, including the following:	Less than Significant

Environmental Issue Area	Significance Before Mitigation	Mitigation Measure	Significance After Mitigation
pollutant concentrations?		1) Water exposed earth surfaces as necessary to eliminate visible dust emissions;	
		2) When grading within 100 feet of any residence, park or other sensitive receptor boundary, utilize pre-soaking with sprinkler or water trucks in addition to normal watering for dust control;	
		<ol> <li>Suspend grading operations when wind is sufficient to generate visible dust clouds;</li> </ol>	
		4) Pave, use gravel cover, or spray a dust agent on all haul roads;	
		5) Impose an onsite speed limit on unpaved roads to 15 mph or lower (this speed must be posted);	
		6) All grading operations shall be suspended when sustained wind speeds exceed 25 mph;	
		<ol> <li>All exposed surfaces and overburden piles shall be revegetated or covered as quickly as possible;</li> </ol>	
		8) If fill dirt is brought to, or stockpiled on, the construction site, tarps or soil stabilizers shall be placed on the dirt piles to minimize dust problems;	
		9) Clean earthmoving construction equipment as needed to ensure that haul trucks leaving the site do not track dirt onto area roadways;	
		10) Cover all trucks hauling soil, sand, and other loose materials and ensure that all trucks hauling such materials maintain at least two feet of freeboard;	
		11) Institute measures to reduce wind erosion when site preparation is completed;	
		12) Install sandbags or other erosion control measure to prevent silt runoff onto public roadways;	
		13) Designate a person or persons to monitor the dust control programs as approved by the SCAPCD, and to order increased watering, as necessary, to prevent the transport of dust offsite. This designee's duties will include holiday and weekend periods when work may not be in progress. A phone number of the applicant's designated contact person shall be included in the Dust Control Plan and updated as necessary.	
		14) The approved Dust Control Plan shall be included on all development plans, including, but not limited to building permit plans and grading plans.	

Environmental Issue Area	Significance Before Mitigation	Mitigation Measure	Significance After Mitigation
Biological Resources: Have a substantial adverse effect, either directly or through habitat modifications, on any species identified as a candidate, sensitive, or special-status species in local or regional plans, policies, or regulations, or by the California Department of Fish and Game or US Fish and Wildlife Service? Interfere substantially with the movement of any native resident or migratory fish or with established native resident or migratory wildlife corridors, or impede the use of native wildlife nursery sites?	Significant	MM 4.1 Regarding the two identified populations of Chaenactis suffrutescens (Shasta chaenactis), as identified and described in the Botanical Resource Survey (Tyler 2014), the following mitigation measures shall be implemented: a. A qualified botanist shall survey the area identified as containing the two plant populations. The extent of the plant populations shall be mapped at a legible scale and include setbacks to identifiable natural and/or human-made structures or features. The map shall be provided for review to Planning Division staff. No land disturbances shall occur until said map is reviewed and approved by Planning Division staff. Prior to any land disturbances within 100 feet of the identified plant populations, construction fencing shall be erected to protect the plant populations, construction fencing shall be located and secured in a manner that does not adversely impact the plant populations. A qualified biologist shall provide best management practices (BMPs) regarding the placement of construction fencing to ensure that the plant populations are not adversely impacted. b. Interpretative signage shall be placed in proximity to the plant populations to educate camp staff and visitors regarding the plant populations or photographic images of the plant shall be included on the signage. A minimum of one sign shall be placed at each of the identified plant populations. The proposed signage shall be submitted to Planning Division staff for review and approval. MM 4.2 Regarding Pacific Fishers (Martes pennant), the following mitigation measure shall be included of the Pacific fisher denning period of March through August, when the female Pacific fisher and kits are vulnerable to incidental take while residing in tree dens or ground dens in the area; or b. If construction or land disturbance activities that involves the removal of vegetation shall be includeed during the denning season (March through August), preconstruction area; or b. If construction shall be computed denning fishers. The survey s	Less than Significant

Environmental Issue Area	Significance Before Mitigation	Mitigation Measure	Significance After Mitigation
		<ul> <li>rodents exposed to rodenticides, the following mitigation measure shall be implemented:</li> <li>No rodenticides shall be used to control the proliferation of rodents.</li> <li>MM 4.4 In order to avoid impacts to nesting migratory birds and/or raptors, including osprey (Pandion haliaetus), protected under California Fish and Game Code Section 3503, one of the following shall be implemented:</li> <li>a. Vegetation removal associated with construction of driveways, structures, and residences shall be limited to September 1 through January 31 when birds are not nesting; or</li> <li>b. If vegetation removal will occur during the avian breeding season of February 1 through August 31, a survey for nesting migratory birds shall be completed by a qualified biologist no more than one week prior to vegetation removal associated with construction of driveways and residences. If an active nest is located during the survey, no vegetation shall be removed until the young have fledged, as determined through additional monitoring by a qualified biologist. The results of the nesting bird survey(s) shall be sent to the Department at: California Department of Fish and Wildlife, Attn: CEQA, 601 Locust Street, Redding, CA 96001.</li> </ul>	
Biological Resources: Have a substantial adverse effect on any riparian habitat or other sensitive natural community identified in local or regional plans, policies, or regulations, or by the California Department of Fish and Game or US Fish and Wildlife Service? Have a substantial adverse effect on federally protected wetlands, as defined by Section 404 of the Clean Water Act (including, but not	Significant	<ul> <li>MM 4.5 Where structures, buildings, or other land disturbing activities are proposed to be located less than 150 feet from a naturally occurring waterway or water body, the following shall be completed:</li> <li>a) A stormwater pollution prevention plan (SWPPP), completed by a Qualified Storm Water Pollution Prevention Plan Developer (QSD), shall be submitted to the Siskiyou County Community Development Department – Planning Division for review and approval. The SWPPP shall be developed to the same standards that would be required for Construction General Permit; and</li> <li>b) Stormwater associated with newly created impervious surfaces shall be retained, detained, or directed away from said waterways or water bodies.</li> <li>MM 4.6 Jurisdictional Waters of the United States, as regulated by the US Army Corps of Engineers (USACE) under Section 404 of the Clean Water Act, shall be avoided; or</li> <li>If avoidance is not possible, an application for a Section 404 permit shall be approved by the USACE prior to any land disturbance activities that would result in the dredge, fill, or alteration of hydrology to any jurisdictional waters. Where avoidance is not possible measures shall be implemented to</li> </ul>	Less than Significant

Environmental Issue Area	Significance Before Mitigation	Mitigation Measure	Significance After Mitigation
limited to, marsh, vernal pool, coastal wetlands, etc.), through direct removal, filling, hydrological interruption, or other means?		<ul> <li>minimize unavoidable impacts, restoration procedures, and compensatory creation or enhancement to ensure no net loss of wetland extent or function.</li> <li>MM 4.7 A no-disturbance buffer of 150-feet from the edge of a bank, edge of the floodplain, or outer edge of the riparian dripline shall be established to the specifications of the California Department of Fish and Wildlife (CDFW). The Project shall result in no net loss of riparian habitat.</li> </ul>	
Cultural Resources: Cause a substantial adverse change in the significance of a historical resource as defined in Section 15064.5? Cause a substantial adverse change in the significance of an archaeological resource pursuant to Section 15064.5? Directly or indirectly destroy a unique paleontological resource or site or unique geological feature? Disturb any human remains, including those interred outside of formal cemeteries? Would the project cause a substantial adverse change in the significance of a tribal cultural resource as defined in Public	Significant	MM 5.1 lf, during the course of project implementation, cultural resources (i.e., prehistoric sites, historic features, isolated artifacts, and features such as concentrations of shell or glass) are discovered, all work shall cease in the area of the find, the Siskiyou County Community Development Department – Planning Division shall be immediately notified, and a professional archaeologist that meets the Secretary of the Interior's Professional Qualifications Standards in prehistoric or historical archaeology shall be retained to determine the significance of the discovery. The County shall consider mitigation recommendations presented by a professional archaeologist and implement a measure or measures that the County deems feasible and appropriate. Such measures may include avoidance, preservation in place, excavation, documentation, curation, data recovery, or other appropriate measures.	Less than Significant

Environmental Issue Area	Significance Before Mitigation	Mitigation Measure	Significance After Mitigation
Resources Code Section 21074?			
Geology and Soils: Result in substantial soil erosion or the loss of topsoil?	Significant	MM 6.1 The applicant shall either revegetate soils disturbed by land clearing for construction of improvements or provide and maintain an adequate ground cover within these disturbed areas. Adequate ground cover may be accomplished through paving and/or laying down wood chips, shredded bark, or similar material(s). If construction activities are suspended for six (6) or more months, disturbed soils shall be revegetated or adequately covered until construction activities resume. Upon completion of construction activities, soils shall be revegetated or adequately covered within six (6) months. All revegetation shall be completed with plants native to the area.	Less than Significant
Hydrology and Water Quality: Expose people or structures to a significant risk of loss, injury, or death involving flooding, including flooding as a result of a failure of a levee or dam?	Significant	<ul> <li>MM 9.1 Prior to any land disturbance activities associated with the construction of the proposed 7-acre pond, the following shall be completed:</li> <li>a) If the dam necessary to impound the proposed pond is subject to Department of Water Resources, Division of Safety of Dams jurisdiction, proof of full compliance with the required permitting and plan approval shall be provided to the Siskiyou County Community Development Department – Planning Division; or</li> <li>b) If the dam necessary to impound the proposed pond is not subject to the Department of Water Resources, Division of Safety of Dams jurisdiction, the applicant shall submit plans to the County stamped by a qualified engineer registered in the State of California detailing the structural design of the dam. The County will review and approve said plans to ensure that the proposed dam is structurally adequate and is not a hazard. The applicant shall be responsible for paying all costs associated with the County's review of said plans. The County retains the right to hire a third-party engineering firm to review the required plans.</li> </ul>	Less than Significant
Noise: Exposure of persons to or generation of noise levels in excess of standards established in the local general plan or noise ordinance or of applicable	Significant	<ul> <li>MM 12.1 During project site development construction activities shall be limited to 7:00 a.m. to 7:00 p.m. Monday through Friday, and from 8:00 a.m. to 6:00 p.m. on Saturdays.</li> <li>Construction activities are prohibited on Sundays and federal holidays. This condition shall be noted on Building Permits documents and any Improvement Plans required for this project.</li> <li>MM 12.2 The use of loud or amplified sound (i.e. music, stereo equipment, public address (PA) systems, etc.) shall be limited to 8:00 AM to 10:00 PM Monday through Saturday, and 9:00 AM to 10:00 PM Sunday and National and State-recognized holidays. Noise shall be limited to 60 dB Leq at the boundaries</li> </ul>	Less than Significant

Environmental Issue Area	Significance Before Mitigation	Mitigation Measure	Significance After Mitigation
standards of other agencies?		of the project site during the hours listed above and 45 dB Leq at all other times.	
Noise: Exposure of persons to or generation of nighttime noise levels.	Significant	<ul> <li>MM 12.3 The Project shall enforce the following in order to limit the potential for nighttime noise disturbances.</li> <li>Camper pick up and drop off hours shall be set to avoid the need for traffic on South Kidder Creek Road between the hours of 10 pm and 7 am. All other camp traffic should be limited to daytime hours to the maximum extent practical.</li> <li>Quiet periods between the hours of 10 pm and 7 am shall be established and strictly enforced by camp personnel.</li> </ul>	Less than Significant
Noise: The Project would generate a substantial, permanent increase in ambient noise levels due to noise produced by traffic increases.	Significant	None feasible, this impact is significant and unavoidable.	Significant Unavoidable
Noise: The Project, when considered with future development, is likely to have a significant cumulative impact due to traffic noise sources.	Cumulatively Considerable	None feasible, this impact is cumulatively considerable and significant and unavoidable.	Cumulatively Considerable, Significant Unavoidable

Due to the data analyzed in the Noise section of the EIR, noting that the project may create a *significant and unavoidable impact*, staff has prepared a Statement of Overriding Considerations pursuant to CEQA Guidelines 15093.

CEQA requires the decision-making agency to balance, as applicable, the economic, legal, social, technological, or other benefits, including region-wide or statewide environmental benefits, of a proposed project against its unavoidable environmental risks when determining whether to approve the project. If the specific economic, legal, social, technological, or other benefits, including region-wide or statewide environmental benefits, of a proposed project outweigh the unavoidable adverse environmental effects, the adverse environmental effects may be considered "acceptable."

When the lead agency approves a project which will result in the occurrence of significant effects which are identified in the final EIR but are not avoided or substantially lessened, the agency shall state in writing the specific reasons to support its action based on the final EIR and/or other information in the record. The statement of overriding considerations shall be supported by substantial evidence in the record.

If an agency makes a statement of overriding considerations, the statement should be included in the record of the project approval and should be mentioned in the notice of determination. This statement does not substitute for, and shall be in addition to, findings required pursuant to Section 15091.

### CEQA Process and the role of the Planning Commission and Board of Supervisors

#### Approving the EIR

CEQA requires the County proceed along one of three paths and find either that:

- (1) The project will not have a significant effect on the environment (and no mitigation measures are required at all); or
- (2) The project will have some significant environmental effects, but all the effects will be eliminated or reduced substantially by mitigation measures.
- (3) The project will have some significant environmental effects and not all of them can be eliminated or reduced by mitigation measures, which then requires the Planning Commission to consider potential "alternative projects" and also, possibly, a Statement of Overriding Considerations.

Here, it is likely the Planning Commission will proceed along the longer third path because the Kidder Creek EIR has identified potential significant environmental impacts that cannot be reduced or eliminated by mitigation measures (specifically traffic noise on Saturday mornings).

However, whether the second or third path, the Planning Commission must first determine that the proposed mitigation measures are sufficient to eliminate, or substantially reduce, the significant environmental impact in these areas and provide reasoning as to those findings. But if the Planning Commission decides a significant environmental impact (such as traffic noise at a peak time) cannot be substantially reduced or eliminated, then the Planning Commission needs to go two additional steps and: (1) consider project alternatives and then, if the project alternatives are not feasible, (2) approve a statement of overriding considerations.

#### Project Alternatives:

A "project alternative" is a "theoretical" modification to a project that would lessen a project's environmental impacts. Project alternatives are only considered when there is an impact that cannot be mitigated. Generally, a project alternative is balanced against the proposed goals of the project in determining whether the project alternative is reasonable to adopt instead.

Here, the Kidder Creek project identifies a substantial environmental impact as to noise, specifically traffic noise on Saturday mornings, that the EIR analysis does not find can be mitigated to a less than significant level. If the Planning Commission finds that traffic noise is a significant effect, that the Planning Commission must consider the project alternatives and either adopt one of them or find the

project alternatives are "infeasible". Generally, a project alternative may be found infeasible if it will not fully satisfy important project objectives, so long as that finding is supported by substantial evidence in the record.

Here, for example, if Project Alternative #3 was adopted (reduced occupancy down to 622 persons) because it addresses the noise impact, then the proposed CEQA findings would need to be adjusted accordingly

#### Statement of Overriding Considerations:

If a proposed project has a substantial impact that cannot be mitigated and none of the project alternatives are feasible, but the project would otherwise be approved, then the last step is making the Statement of Overriding Considerations (SOC). The purpose of the SOC is to identify that the project has overriding benefits that justify approving the project despite its environmental harm.

### Disapproving the EIR

For the Planning Commission's information, and on an entirely different note, a lead agency may refuse to certify a final EIR if it finds that the final EIR is inadequate. An EIR may be inadequate if revisions to the EIR are required to: (1) respond to changes to the project, (2) because of changes in circumstances, or (3) new information arose after the final EIR was completed. If the final EIR must be revised, the revised portions of the EIR may have to be circulated for public review and comment before it is certified.

# Comments

This project has been circulated to Siskiyou County Reviewing Agencies and State Responsible Agencies a number of times. A Notice of Public Hearing was published in the Siskiyou Daily News on August 3, 2022 and mailed to property owners within 300 feet of the applicant's property. A Notice of Intent for the preparation of the IS/MND was published on September 7, 2016, acknowledging the 30-day public comment review. A Notice of Preparation for the draft EIR was published on August 31, 2018, acknowledging the 45-day public comment review period. A Notice of Availability for the draft EIR was published on August 7, 2019, acknowledging the 45-day public comment review period. A Notice of Availability (for the partial recirculated EIR) was published on May 5, 2022, acknowledging the 45-day public comment review period. A second Notice of Availability (for the partial recirculated EIR) was published on June 23, 2022, acknowledging the 45-day public comment review period.

Copies of the Public Hearing Notice and Notice of Intent can be found in Exhibit C.

Over 290 public comments have been received at the time this staff report was written. Public and agency comments can be found in the final EIR. Comments received after August 9, 2022, can be found in Exhibit D.

### Siskiyou County Air Pollution Control District – July 28, 2014

APCD has no comments on the proposed project.

<u>Planning Response:</u> No response necessary.

### Siskiyou County Air Pollution Control District – September 20, 2019

APCD asked what ongoing measures will assure less than significant air quality impacts, specifically those originating from fugitive dust from surface soils, with potential for air-borne crystalline silica, and source of nuisance complaints due to vehicular traffic, RVs, and horseback riding over the Camp's unpaved roadways especially during peak use?

Planning Response: Mitigation Measures related to Air Quality are contained in the draft EIR.

#### Siskiyou County Public Works Department – August 5, 2014

Public Works had comments regarding the 2014 traffic analysis and questioned how the zoning change would impact the road usage.

Planning Response: No response necessary.

#### Siskiyou County Environmental Health Division – October 22, 2021

Environmental Health has no comments on the proposed project.

Planning Response: No response necessary.

#### California Department of Forestry and Fire Protection (CalFire) – August 10, 2014

This comment letter reinforced the previous comments contained in letters from CalFire dated November 8, 2011, and April 14, 2014, which indicated an on-site water supply for fire protection is required should a new parcel be created.

Planning Response: A new parcel will not be created; thus, this requirement does not apply.

#### California Department of Forestry and Fire Protection (CalFire) – September 2, 2016

The following comments from CalFire reflect the basic Resource Management policies of the Board of Forestry and Fire Protection and CAL FIRE on CEQA review requests. These policies apply to both Local and State Responsibility Areas.

- 1. If any timber operations (as defined by PRC Section 4527) are involved with a project, they must be approved by CAL FIRE prior to undertaking operations. A Timber Harvesting Plan (THP) may be required. A Timberland Conversion Permit (TCP) may also be required.
- 2. If a proposed project will result in the conversion of greater than three (3) acres of timberland to non-timber use, a TCP is required prior to undertaking any conversion operations. Provisions and procedures for filing an application for a TCP are found in Article 9, Division 4, Chapter 8 of the Public Resources Code. If the area to be converted is less than three acres, the project may qualify for a "Less Than 3-Acre Conversion Exemption" under 14CCR 1104.
- Section PRC 1104.2 (Exemption for Conversion of Non-TPZ Land for Subdivision Development) allows exemption from the TCP rules if timber operations are conducted as a means to convert non-TPZ land, three acres or larger, to subdivision development A Notice of Exemption from Timberland Conversion Permit for Subdivision form will still be required. Please reference this section code for the particulars of the exemption.

Planning Response: No timber operations will be occurring on site.

### California Department of Forestry and Fire Protection (CalFire) – September 10, 2018

CalFire submitted the same letter with the same information that was dated on September 2, 2016.

<u>Planning Response:</u> No response necessary.

### California Department of Forestry and Fire Protection (CalFire) – September 17, 2018

CalFire provided additional comments regarding roadway requirements below:

1. Road and Street Networks: 1273.01, 1273.02, 1273.03, 1273.04, 1273.05, 1273.06, 1273.07, 1273.08, 1273.09, 1273.11

Due to the increased number of people proposed to occupy the camp facility the roadway width of South Kidder Creek Road will need to meet the road width requirements of section 1273.01

A secondary deeded access road other than South Kidder Creek Road must be identified to facilitate emergency response and civilian evacuation concurrently in a wildfire emergency. The Secondary access road must meet and be maintained to the required road standards.

- 2. Road Signing: 127 4.01, 127 4.02, 127 4.03, 127 4.04, 127 4.05, 127 4.06, 127 4.07
- 3. Fuel Modification: 1276.02, 1276.03

Additionally, 4290 requirements must be met during subsequent building permit applications are as follows:

1. Water Standards: 1275.10, 1275.15, 1275.20

This project is not served by a municipal water system or Insurance Services Office (ISO) 88 rated fire district station with water tender within 5 miles, on-site water supply for fire protection will be required for new parcels developed after 1991. Water supply amount will be dictated by the cubic footage of the structure it is to serve.

2. Driveway Design and Surface Requirements 1273.02, 1273.03, 1273.04, 1273.05, 1273.06, 1273.07, 1273.10, 1273.11

All access roads in the ranch must meet the road width requirement of 20 feet and all road surfaces and structures must meet surface and weight requirements.

- 3. Addresses for Buildings: 1274.08, 1274.09, 1274.10
- 4. Fuel Modification and Standards:1276.01, 1276.02

In addition to the Public Resources Code 4290 requirements, if timber is to be commercially harvested as part of this subdivision creation, the conditions set forth in the Z'berg-Nejedly Forest Practice Act of 1973 (California Code of Regulations Title 14, Division 1.5) must be adhered to.

5. Other Items for Consideration:

Water Supply for fire Protection-based on the California Fire Code or the current code in place at the time of construction.

The Kidder Creek Orchard Camp appears to meet the definition of an Organized Camp per California Health and Safety Code 18897. Thus, must comply with the fire safety requirements in the California Code of Regulations and Panic Safety Standards as they pertain to Organized Camps.

<u>Planning Response:</u> The 4290 requirements described above will be incorporated prior to issuance of the Use Permit.

### California Department of Forestry and Fire Protection (CalFire)- December 2, 2018

CalFire included the following recommendations in their comment letter:

- Improvement of the roadway from South Kidder Creek Road at the camps entrance through the camp to Patterson Creek Road to meet The California Code of Regulations Title 14 sections 1273.01-1273.11 would be required.
- Deeded access from landowners through parcels connecting the unimproved dirt road from Kidder Creek Camp to Patterson Creek Road would be required.
- An emergency Break-Away style gate would be required for any gate on the roadway.
- South Kidder Creek Roads width was measured in several locations from North Highway 3 to the Kidder Creek Orchard Camp entrance. South Kidder Creek Road met the width requirements of The California Code of Regulations Title 19 on the date of the tour and does not appear to need improvement.

<u>Planning Response:</u> The recommendations described above will be incorporated prior to the issuance of the Use Permit.

### California Department of Fish and Wildlife (CDFW) – August 29, 2014

CDFW recommended an analysis of impacts of the proposed project on salmonid species. The Department recommended that the applicant contact the State Water Resources Control Board (SWRCB) regarding the water rights that will be used to fill the pond, as SWRCB may require permits to allow for water usage. CDFW noted that potential impacts be analyzed, and avoidance or mitigation measure incorporated to avoid impacting identified wetland features. CDFW also mentioned that a Lake or Streambed Alteration Agreement (LSAA) may be required. CDFW noted that the Wildlife Resources Report dated January 2014 did not adequately capture year-round wildlife use and recommended completion of additional surveys. The Department also suggested wildlife movement corridor studies and better defining vegetation classification systems. CDFW recommended using downward facing lighting, should lighting be constructed.

<u>Planning Response:</u> These recommendations have been analyzed, discussed, and incorporated in the EIR.

#### California Department of Fish and Wildlife (CDFW) – February 29, 2016

CDFW mentioned that the Pacific Fisher warrants special considerations, as does the osprey nest and nest tree observed during wildlife surveys. They asked that the observation of these species be submitted to the California Natural Diversity Database.

<u>Planning Response:</u> These recommendations have been analyzed, discussed, and incorporated in the EIR.

### California Department of Fish and Wildlife (CDFW) – October 5, 2016

CDFW commented on the IS/MND revised their comments based on site visits in 2015. CDFW asked to be consulted during the design process of the pond and made specific suggestions to Mitigation Measure 4.1:

- 1. Add the California Native Plant Native Society (CNPS) Rare Plant Rank in designation to the IS/MND and the interpretative signage that will be installed in proximity to the onsite plant populations.
- 2. Include language from the CNPS website describing the Rare Plant Rank in order to highlight the species special status such as: "All of the plants constituting California Rare Plant Rank 1B meet the definitions of the California Endangered Species Act of the California Department of Fish and Game Code, and are eligible for state listing".

CDFW also suggested increasing the distance to ¼ of a mile around a natal den or 375 feet around a material den, consistent with Department of Forestry and Fire Protection recommendations. CDFW suggested included the requirement of a Stormwater Pollution Protection Plan (SWPP) prior to land disturbance activities within 50 feet of a waterway. The Department also recommended adding a no-disturbance buffer around all onsite waterways and wetlands. CDFW suggested a no-disturbance buffer of at least 150 feet from the edge of bank or outer edge of the riparian dripline, whichever is greater, be placed along Kidder Creek. CDFW also recommended that potential future impacts to wetlands should be mitigated to a ratio of no less than 3:1. The Department noted spraying a dust suppression agent in any location where transmission to a waterway could occur and that native vegetation should be utilized if possible. Lastly, the Department noted they were appreciated of relocation of the Maintenance Shop.

<u>Planning Response:</u> These recommendations have been analyzed, discussed, and incorporated in the EIR.

### California Department of Fish and Wildlife (CDFW) – September 25, 2018

CDFW provided the following recommendations after reviewing the Notice of Preparation (NOP) for the draft Environmental Impact Report (EIR):

- 1. A complete assessment of the flora and fauna within and adjacent to the Project area, with particular emphasis upon identifying special-status species including rare, threatened, and endangered species. This assessment should also address locally unique species, rare natural communities, and wetlands. The assessment area for the Project should be large enough to encompass areas potentially subject to both direct and indirect Project affects. Both the Project footprint and the assessment area (if different) should be clearly defined and mapped in the draft EIR. Previous surveys were conducted for the Project during the preparation of the Draft Initial Study/Mitigated Negative Declaration.
- 2. A thorough discussion of direct, indirect, and cumulative impacts expected to adversely affect biological resources, with specific measures to offset such impacts, should be included.
- 3. A range of Project alternatives shall be analyzed to ensure that the full spectrum of alternatives to the proposed Project are fully considered and evaluated. Alternatives which avoid or otherwise minimize impacts to sensitive biological resources shall be identified.

Kidder Creek Orchard Camp Zone Change (Z-14-01) and Use Permit (UP-11-15)

- 4. Mitigation measures for adverse Project-related impacts to sensitive plants, animals, and habitats should be developed and thoroughly discussed. Mitigation measures should first emphasize avoidance and reduction of Project impacts. For unavoidable impacts, the feasibility of on-site habitat restoration or enhancement should be discussed. If on-site mitigation is not feasible, off-site mitigation through habitat creation, enhancement, acquisition and preservation in perpetuity should be addressed.
- 5. Please include fuel modification impacts on vegetation in the biological resources section of the draft EIR. All impacts, including future maintenance, should be quantified and described.
- 6. Take of species of plants or animals listed as endangered or threatened under CESA is unlawful unless authorized by the Department. FGC section 86 defines "take as means to hunt, pursue, catch, capture, or kill, or to attempt to hunt, pursue, catch, capture, or kill. FGC section 2081(b) (also known as an Incidental Take Permit) allows the Department to authorize incidental take during Project construction or over the life of the Project. The draft EIR must state whether the Project could result in any amount of incidental take of any CESA-listed species. Early consultation for incidental take permitting is encouraged, as significant modification to the Project's description and/or mitigation measures may be required in order to obtain a CESA Permit. Information on how to obtain an Incidental Take Permit is available through the Departments website at: https://www.wildlife.ca.gov/Conservation/CESA/Incidental-Take-Permits.

The Departments issuance of a CESA Permit for a project that is subject to CEQA will require CEQA compliance actions by the Department as a Responsible Agency. The Department as a Responsible Agency under CEQA will consider the Lead Agency's Environmental Impact Report for the Project. The Department may require additional mitigation measures for the issuance of a CESA Permit unless the Project CEQA document addresses all Project impacts to listed species and specifies. a mitigation monitoring and reporting program that will meet the requirements of a CESA Permit.

- 7. The Department has responsibility for wetland and riparian habitats. It is the policy of the Department to strongly discourage development in wetlands of conversion of wetlands to uplands. We oppose any development or conversion which would result in a reduction of wetland acreage or wetland habitat values, unless, at a minimum, Project mitigation assures there will be •no net loss· of either wetland habitat values or acreage. If applicable, the EIR should demonstrate that the Project will not result in a net loss of wetland habitat values or acreage.
- 8. Consistent with our previous letters, the Department recommends consultation · with the State Water Resources Control Board (SWRCB) regarding water rights that were previously proposed to fill the new pond. The SWRCB Division of Water Rights may require permits or an amendment of the existing decree to allow for the previously proposed use of upstream water to fill the new pond. The Department requests to be copied on water right applications for new permits and amendments as well as final authorizations.
- 9. The project may require notification to the Department pursuant to FGC section 1602 prior to the applicant's commencement of any activity that will substantially divert or obstruct the natural flow or substantially change the bed, channel, or bank (which may include associated riparian resources) of a river, stream or lake, or use material from a streambed. The Department's issuance of a Lake or Streambed Alteration Agreement for a project that is subject to CEQA will require CEQA compliance by the Department as a Responsible Agency. The Department as a

Responsible Agency under CEQA may consider the local jurisdiction's (Lead Agency) Environmental Impact Report for the Project. To minimize additional requirements by the Department pursuant to FGC section 1600 et seq. and/or under CEQA, the document should fully identify the potential impacts to the lake, stream or riparian resources and provide adequate avoidance, mitigation, monitoring and reporting commitments for issuance of the agreement. A Streambed Alteration Agreement notification package may be obtained through the Department's <u>website</u>.

10. CEQA requires that information developed in EIRs and negative declarations incorporated into a database that may be used to make subsequent or be supplemental environmental determinations. (Pub. Resources Code, section subd. (e)). Please report any special status species and natural 21003, communities detected during Project surveys to the CNDDB. The CNNDB field survey form can be found at the following link: https://nrm.dfg.ca.gov/FileHandler.ashx?DocumentID=25739.

The completed form can be mailed electronically to CNDDB at the following email address: CNDDB@wildlife.ca.gov. Alternately, an online field survey form is also available at this <u>link</u>.

<u>Planning Response:</u> These recommendations have been analyzed, discussed, and incorporated in the EIR.

## California Department of Fish and Wildlife (CDFW) – September 19, 2019

The Department reiterated a number of recommendations from past comment letters, specifically related to the Coho Salmon, New Pond, Kidder Creek Floodplain, LSAA, Wetland and Riparian Resources, the Pacific Fisher, Native Vegetation, Dust Suppression, and Environmental Data.

<u>Planning Response:</u> These recommendations have been analyzed, discussed, and incorporated in the EIR.

### California Department of Transportation (Caltrans) – October 26, 2011

Caltrans commented that the existing camp has operated for many years without incident. The highway intersection has adequate sight distance. Caltrans main concern is with the new facilities, additional staff, and the large increase in the number of campers proposed that there is the potential that future improvements to the highway intersection will be needed. The improvements could include intersection illumination and turn lane channelization. It is unknown whether the proposed increase in campers, staff, and facilities phased over 20-years will change the existing traffic conditions such that the improvements will be needed. Therefore, they suggested that the use permit include conditions of approval for providing proportionate share mitigation for intersection illumination and turn lane improvements.

<u>Planning Response:</u> The project applicant will work with the County Public Works Department on any potentially or necessary roadway and/or lighting improvements.

### North Coast Regional Water Quality Control Board (NCRWQCB) – October 14, 2016

NCRWQCB offered the following comments:

- Obtain Appropriate Permits
- Delineate Surface Water Buffer Zones

- Implement Storm Water Runoff Controls
- Comply with Onsite Water Treatment Systems (OWTS) Policy
- Provide for Adequate Wastewater Treatment and Disposal

<u>Planning Response:</u> The project applicant will obtain all permits necessary to carry out the project.

#### North Coast Regional Water Quality Control Board (NCRWQCB) – August 30, 2018

NCRWQCB noted that the proposed pond sufficiently avoids impacts to jurisdictional waters and would not require a 401-water quality certification. The proposed creek crossing(s) on existing camp roads would likely require 401 certification coverage, as they would result in excavation and fill placement in waters of the State.

<u>Planning Response:</u> The project applicant will obtain any permits necessary to carry out the project.

### <u>National Oceanic and Atmospheric Administration (NOAA) National Marine Fisheries Service –</u> <u>September 4, 2019</u>

NOAA mentioned that their comments stem from the cumulative impacts of permitted wells, surface diversions, a proposed water storage pond, and significant camp expansion (165 guests to 844 guests) that will have undetermined surface flow effects within Kidder Creek and the mainstem Scott River, both of which contain habitat important to the survival and recovery of SONCC coho salmon, and salmonids generally. Note that these concerns have previously been brought to the attention of the Siskiyou Board of Supervisors in an October 23, 2018 letter from NMFS (NMFS 2018), detailing potential adverse effects to water temperature and flow volume in SONCC coho salmon critical habitat from further water development in basins that are unsustainably managed.

NMFS encouraged Siskiyou County, and the Scott River Groundwater Sustainability Agency (GSA) in particular, to consider how implementation of the proposed Kidder Creek Orchard Camp Zone Change and Use Permit will affect compliance with the SGMA in the Kidder Creek watershed and downstream.

<u>Planning Response:</u> See Appendix L, Supplemental Groundwater and Surface Water Analysis for Kidder Creek Orchard Camp Zone Change and Use Permit.

## **Planning Staff Recommendations**

- Adopt Resolution PC-2022-018 taking the following actions:
  - Conditionally approve the proposed Use Permit based on the recommended findings and subject to the recommended conditions of approval; and
  - Recommend the Board of Supervisors approve the Zone Change request based on the recommended findings and subject to the recommended conditions of approval; and
  - Recommend the Board of Supervisors approve the Environmental Impact Report (EIR) in accordance with Sections 15091 and 15092 of the CEQA Guidelines.
  - Recommend the Board of Supervisors accept and approve the Statement of Overriding Considerations in accordance with Section 15093 of the CEQA Guidelines.

# **Suggested Motion**

I move that we adopt Resolution of the Planning Commission of the County of Siskiyou Recommending that the Siskiyou County Board of Supervisors Approve the Kidder Creek Orchard Camp Zone Change (Z-14-01), and Approve the Use Permit (UP-11-15), Approve the Project's Environmental Impact Report (EIR), Make All Findings Required Under the California Environmental Quality Act (CEQA), Including a Statement of Overriding Considerations in Accordance with the California Environmental Quality Act (CEQA) For the Kidder Creek Orchard Camp Zone Change (Z-14-01), and Approve the Use Permit (UP-11-15)

# Preparation

Prepared by the Siskiyou County Planning Division.

For project specific information or to obtain copies for your review, please contact:

Hailey Lang, Deputy Director of Planning Siskiyou County Planning Division 806 S. Main Street Yreka, California 96097

## Resolution PC 2022-018

A Resolution of the Planning Commission of the County of Siskiyou Recommending that the Siskiyou County Board of Supervisors Approve the Kidder Creek Orchard Camp Zone Change (Z-14-01), and Approve the Use Permit (UP-11-15), Approve the Project's Environmental Impact Report (EIR), Make All Findings Required Under the California Environmental Quality Act (CEQA), Including a Statement of Overriding Considerations in Accordance with the California Environmental Quality Act (CEQA) For the Kidder Creek Orchard Camp Zone Change (Z-14-01), and Approve the Use Permit (UP-11-15)

**Whereas,** Kidder Creek Orchard Camp submitted an application to change the zoning of APN 025-370-380 from Timber Production (TPZ) to Rural Residential (R-R) and to increase occupancy from 310 to 844 guests, staff, and volunteers, and add additional structures and recreational features, thus requiring a Use Permit; and

**Whereas,** the project site is currently developed and operated as a private recreational facility; and

**Whereas,** a Notice of Public Hearing was published in the Siskiyou Daily News on August 3, 2022; and

**Whereas,** public hearing notices were provided pursuant to Siskiyou County Code Section 10-6.2805 et seq.; and

**Whereas,** comments received on the project resulted in conditions of approval being recommended by staff; and

**Whereas,** the Planning Division presented its oral and written staff report on the Kidder Creek Zone Change (Z-14-01) at a regular meeting of the Planning Commission on August 17, 2022 and November 16, 2022; and

**Whereas,** the County of Siskiyou determined that the Project requires review under the California Environmental Quality Act ("CEQA") (Pub. Resources Code section 21000 et seq.); and,

**Whereas,** the Project qualifies as a project under the California Environmental Quality Act (CEQA), Public Resource Code §§21000-21178; and,

Whereas, an Environmental Impact Report (EIR) was prepared for the Project; and,

**Whereas,** on August 31, 2018, the County of Siskiyou distributed a Notice of Preparation ("NOP") of an EIR requesting that all interested parties provide comments on the scope of the EIR no later than October 1, 2018; and,

**Whereas,** all comments received on the NOP were addressed in the Kidder Creek Orchard Camp Project DEIR; and,

**Whereas**, on August 7, 2019, a Notice of Availability of the Kidder Creek Orchard Camp Project DEIR was provided to all property owners within 300' of the property, and posted to the County's website providing notice that the DEIR was available for public review and comment; and,

**Whereas,** the DEIR for the Project was circulated for a 45-day public review and comment period between August 7, 2019 and September 20, 2019; and,

**Whereas**, on May 5, 2022, a Notice of Availability of the Kidder Creek Orchard Camp Project DEIR was provided to all property owners within 300' of the property, and posted to the County's website providing notice that the DEIR was available for public review and comment; and,

**Whereas,** the DEIR for the Project was circulated for a 45-day public review and comment period between May 5, 2022 and June 18 2022; and,

**Whereas**, on June 23, 2022, a Notice of Availability of the Kidder Creek Orchard Camp Project DEIR was provided to all property owners within 300' of the property, and posted to the County's website providing notice that the DEIR was available for public review and comment; and,

**Whereas,** the DEIR for the Project was circulated for a 45-day public review and comment period between June 23, 2022 and August 8, 2022; and,

**Whereas,** on November 1, 2022, in accordance with CEQA, the FEIR was made available, at least ten days prior to the Planning Commission's hearing of the EIR; and,

**Whereas,** the Project does have the potential to result in a significant adverse impact on wildlife resources as defined in the State Fish and Game Code, either individually or cumulatively, though it is not exempt from Fish and Game filing fees; and,

Whereas, it is recognized that the Project would generate a substantial, permanent increase in ambient noise levels due to noise produced by traffic increases and the Project, when considered with future development, is likely to have a significant cumulative impact due to traffic noise sources and will constitute a significant and unavoidable impact; and, **Whereas,** although the EIR identifies Mitigation Measures and a Mitigation Monitoring and Reporting Program has been prepared and set forth within the FEIR because impacts remain significant and unavoidable a statement of overriding considerations, has been prepared in accordance with CEQA Guidelines Section 15093; and,

**Whereas,** pursuant to CEQA, a Mitigation Monitoring and Reporting Program will be prepared pursuant to CEQA Guidelines 15902, to ensure that all mitigation measures are fully implemented; and,

**Whereas,** the Planning Commission recommends that the Siskiyou County Board of Supervisors find that specific economic, legal, social, technological or other consideration outweigh any significant environmental effects of the Project which cannot be fully mitigated; and,

**Whereas**, the "Findings of Fact Regarding Environmental Impacts, Mitigation Measures, Alternatives, Overriding Considerations for the Kidder Creek Orchard Camp Project," (the "CEQA Findings and Statement of Overriding Considerations"), Zoning, General Plan, and Scott Valley Area Plan Findings, and Conditions of Approval contained in Exhibit A-3 hereto, which is incorporated herein by reference, has been prepared in order to satisfy the requirements of Public Resources Code § 21081, subdivision (a);

## Now, Therefore, Be It Resolved that:

- 1. The above recitals are true and correct, incorporated herein by reference and adopted as findings of the Planning Commission.
- Recommend the Board of Supervisors approve the Use Permit request based on the recommended findings and subject to the recommended conditions of approval
- 3. Recommend the Board of Supervisors approve the Zone Change request based on the recommended findings and subject to the recommended conditions of approval; and
- 4. Recommend the Board of Supervisors certify the Environmental Impact Report (EIR) in accordance with Sections 15091 and 15092 of the CEQA Guidelines.
- 5. The Planning Commission recommends that the Siskiyou County Board of Supervisors certify the Kidder Creek Orchard Camp Project Environmental Impact Report as an adequate description of the impacts of the Project in compliance with CEQA, and the State CEQA Guidelines.
- 6. The Planning Commission recommends that the Siskiyou County Board of Supervisors certify that Kidder Creek Orchard Camp Project Environmental

Impact Report was presented to and considered by the decision-making body prior to making a decision on the Project.

- 7. The Planning Commission recommends that the Siskiyou County Bord of Supervisors certify that the Kidder Creek Orchard Camp Environmental Impact Report reflects the independent judgment and analysis of the County.
- 8. The documents and other materials that constitute the record of proceedings on which this decision is based are located at 806 South Main Street, Yreka, CA 96097. The custodian for these documents is Siskiyou County Community Development Department, Planning Division. This information is provided in compliance with Public Resources Code §21081.6(a)(2) and 14 Cal Code Regs §15091(e).

**Be It Further Resolved** that the County of Siskiyou Planning Commission hereby recommends that the Board of Supervisors of the County of Siskiyou certify the Environmental Impact Report and adopt the CEQA Findings and Statement of Overriding Considerations for the Kidder Creek Orchard Camp Project (Z-14-01 and UP-11-15), based upon the whole of the record and attached hereto as Exhibit A-3.

**Be It Further Resolved** that the Planning Commission adopts the recommended conditions of approval and findings set forth as Exhibit A-1 and A-2 and as attached hereto

It is Hereby Certified that the foregoing Resolut	ion PC-2022	-018 was duly
adopted on a motion by Commissioner		and seconded by
Commissioner	at a regular	meeting of the
Siskiyou County Planning Commission held on the 16 <sup>th</sup> following vote:	day of Novei	mber 2022 by the

Ayes:

Noes:

Absent:

Abstain:

Siskiyou County Planning Commission

Jeff Fowle, Vice Chair

Witness, my hand and seal this 16th day of November 2022

Hailey Lang, Secretary of the Commission

## Exhibit A-1 to Resolution PC 2022-018 Notations and Recommended Conditions of Approval

### Notations

- Within ten (10) days following the date of the decision of the Siskiyou County Planning Commission, the decision may be appealed to the Siskiyou County Board of Supervisors. The appeal shall be filed with the Clerk of the Board of Supervisors.
- If timber is to be commercially harvested as part of the zone change, the conditions set forth in the California Forest Practice Rules pertaining to Conversion of Timberland (Title 14, CCR, Article 7, Section 1104.02) shall be adhered to.
- If any timber operations (as defined by PRC Section 4527) are involved with a project, they must be approved by Cal Fire prior to undertaking operations. A Timber Harvesting Plan (THP) may be required. A Timberland Conversion Permit (TCP) may also be required.
- 4. If a proposed project will result in the conversion of greater than three (3) acres of timberland to non-timber use, a TCP is required prior to undertaking any conversion operations. Provisions and procedures for filing an application for a TCP are found in Article 9 of Division 4, Chapter 8 of the Public Resources Code. If the area to be converted is less than three acres, the project may qualify for a "Less Than 3-Acre Conversion Exemption" under 14CCR 1104.
- 5. A building permit must be obtained prior to any future development or placement of structures on the property. This requirement includes, but is not limited to, any enlargement, alteration, replacement, repair, or improvement of any existing structures.

## Conditions of Approval (for UP 11-15)

- The project shall substantially conform to the project description reviewed by the Planning Commission on August 17, 2022, and subsequently approved by the Siskiyou County Board of Supervisors. Any proposed amendment(s) shall be submitted for consideration to the Deputy Director of Planning to determine the review process pursuant to the Siskiyou County Code. Minor amendments shall be considered by the Community Development Director. Major amendments shall be considered by the Planning Commission.
- 2. Any future development or land uses shall comply with the R-R and AG-1 zoning districts.
- 3. Development of the subject property shall comply with all adopted rules and regulations of the Siskiyou County Code and all other local and State and/or Federal regulatory agencies.
- 4. Prior to the issuance of the Use Permit, the project must comply with all applicable 2014 4290 standards identified by CAL FIRE in their letter dated December 2, 2018.
- 5. Prior to the construction of the pond, the applicant must meet all requirements identified by Department of Water Resources, the United States Army Corps of Engineers (USACE), or any other State and/or Federal agency requirements.
- 6. An approved Dust Control Plan is required prior to the construction of any onsite improvements that have the potential to generate dust.
- 7. If vegetation removal occurs during the Pacific Fisher denning season (March through August), a Pacific Fisher pre-construction survey must be submitted to California Department of Fish and Wildlife and the County Planning Division.
- 8. No rodenticides shall be used to control the proliferation of rodents.
- 9. Vegetation removal shall be consistent with adopted Mitigation Measure 4.4 (Biological Resources) contained in the Environmental Impact Report (EIR).
- 10. The Wildland Fire Emergency Plan and a facility inspection will be reviewed by the Fire Marshall annually prior to the start of the summer operating season.
- 11. A stormwater pollution prevention plan (SWPPP), shall be completed by a Qualified Storm Water Pollution Prevention Plan Developer (QSD), shall be submitted to the Siskiyou County Community Development Department – Planning Division for review and approval prior to the start of construction on new or expanded camp facilities.
- 12. If necessary, an application for a Section 404 permit shall be approved by the USACE prior to any land disturbance activities that would result in the dredge, fill, or alteration of hydrology to any jurisdictional waters.

- 13. If, during the course of project implementation, cultural resources (i.e., prehistoric sites, historic features, isolated artifacts, and features such as concentrations of shell or glass) or paleontological resources (e.g., fossils) are discovered, all work shall cease in the area of the find, the Siskiyou County Community Development Department Planning Division shall be immediately notified, and a professional archaeologist/paleontologist that meets the Secretary of the Interior's Professional Qualifications Standards in prehistoric or historical archaeology shall be retained to determine the significance of the discovery.
- 14. The applicant must carry out requirements identified in Mitigation Measure 6.1 (Geology and Soils) contained in the Environmental Impact Report (EIR).
- 15. The project applicant shall coordinate with the County Public Works Department to clear up any vegetation on South Kidder Creek Road, if deemed necessary.
- 16. No fireworks or campfires shall be utilized on site unless otherwise approved by CAL FIRE.
- 17.All Mitigation Measures contained in the Environmental Impact Report must be met.
- 18. The applicant shall defend, indemnify, and hold harmless the County, its agents, officers, and employees from any claim, action, or proceeding (collectively, "Action") against the County, its agents (including consultants), officers or employees to attack, set aside, void, or annul the approvals, or any part thereof, or any decision, determination, or Action, made or taken approving, supplementing, or sustaining, the project or any part thereof, or any related approvals or project conditions imposed by the County or any of its agencies, departments, commissions, agents (including consultants), officers or employees, concerning the project, or to impose personal liability against such agents (including consultants), officer or employees resulting from their nonnegligent involvement in the project, which action is brought within the time period provided by law, including any claim for private attorney general fees claimed by or awarded to any party from the County. Said responsibilities shall be pursuant to the County's standard Agreement for Indemnification in effect at the time of application approval or Agreement for Indemnification if signed and effective prior to the date the application is approved. In the event that the applicant fails to comply with the terms of the applicable agreement, the applicant does hereby consent and agree to all remedies in said agreement and does hereby agree and consent to the County rescinding all applicable project approvals.

# Findings

#### Zoning Consistency Findings

- 1. The proposed Zone Change is consistent with the applicable elements and policies of the Siskiyou County General Plan, as documented herein.
- 2. The proposed Zone Change application is consistent with Siskiyou County Code, Title 10, Chapter 6, Article 11.
- 3. The proposed Zone Change of Timber Production (TPZ) to Rural Residential (R-R) is consistent with existing and permitted land uses surrounding the project site.
- 4. The proposed Zone Change is compatible with the surrounding zoning of Timberland Production (TP) and Rural Residential (RR).
- 5. The Planning Commission has considered all written and oral comments received and based on its analysis of the public testimony and staff's analysis, the Commission has determined that the project as designed and conditioned would be compatible with existing and planned uses of the area.

#### **General Plan Consistency Findings**

#### **Composite Overall Policies**

Policy #41.3: The following policies shall determine the location of any proposed use of land:

b. All light commercial, light industrial, multiple family residential, and commercial/recreational, public and quasi-public uses must provide or have direct access to a public road capable of accommodating the traffic that could be generated from die proposed use.

The proposed project has existing access and access improvements will be made under Condition of Approval #4.

e. All proposed uses of the land shall be clearly compatible with the surrounding and planned uses of the area.

The proposed and current uses include agricultural, open space, and recreational, which are compatible to the surrounding area.

f. All proposed uses of the land may only be allowed if they clearly will not be disruptive or destroy the intent of protecting each mapped resource.

The proposed uses will not destroy or disrupt any mapping resource.

Policy #41.6: There shall be a demonstration to the satisfaction of the Siskiyou County Health Department and/or the California Regional Water Quality Control Board that sewage disposal from all proposed development will not containment ground water.

The proposed project will meet any requirements of the Siskiyou County Health Department and the California Regional Water Quality Control Board related to sewage disposal and ground water contamination.

Policy #41.7: Evidence of water quality and quantity acceptable to the Siskiyou County Health Department must be submitted prior to development approval.

The proposed project will meet any requirements of the Siskiyou County Health Department related to water quality and quantity.

Policy #41.8: All proposed development shall be accompanied by evidence acceptable to the Siskiyou County Health Department as to the adequacy of on-site sewage disposal or the ability to connect into an existing city or existing Community Services District with adequate capacity to accommodate the proposed development. In these cases, the minimum parcel sizes and uses of the land permitted for all development will be the maximum density and lands uses permitted that will meet minimum water quality and quantity requirements, and the requirements of the county's flood plain management ordinance.

#### This policy will be met through Condition of Approval #3.

Policy #41.9: Buildable, safe access must exist to all proposed uses of land. The access must also be adequate to accommodate the immediate and cumulative traffic impacts of the proposed development.

The proposed project has existing access and access improvements will be made under Condition of Approval #4.

Policy #41.10: All area plans adopted by the county will take precedence to any policies of the county wide Land use Element. Any area plan prepared for any area of the County must be geographically defined in a logical manner and contain all requirements of applicable state laws. Any plan approved by the Board of Supervisors will become a part of the County Land Use Element for that applicable portion of the county.

The proposed project conforms to the requirements of both the General Plan and the Scott Valley Area Plan.

Policy #41.12: All significant historic and prehistoric places and features when identified shall be preserved and protected in accordance with accepted professional practices.

Should any historic features be found, the project applicant will need to carry out requirements identified in Condition of Approval #15.

Policy #41.13: All rare and endangered plant species identified and recognized by state and federal government shall be preserved and protected in accordance with accepted professional practices.

The proposed project will carry out the mitigation measures defined in the approved Final Environmental Impact Report (FEIR), SCH # 2016092016.

Policy #41.18: Conformance with all policies in the Land Use Element shall be provided, documented, and demonstrated before the County may make a decision on any proposed development.

The proposed project conforms to the policies identified in the Land Use Element.

Policy #41.19: It is the intent of all the policies in the Land Use Element to accomplish the following:

b. Ensure compatibility of all land uses. (Subsections a, c, and d are not applicable to the project.).

The proposed project is compatible with surrounding land uses.

#### Map 3: Building Foundation Limitations

Policy #8: Enforce building construction standards (Uniform Building Code) and public works requirements.

All proposed building will meet California Building Code requirements.

#### Map 4: Severe Septic Tank Limitations

Policy #10: Single family residential, heavy or light industrial, heavy or light commercial, open space, non-profit and non-organizational in nature recreation uses, commercial/recreation uses, and public or quasi-public uses only may be permitted

The permitted uses will not create erosion or sedimentation problems.

The proposed Zone Change and Use Permit will not create erosion or sedimentation problems.

#### Map 5: Excessive Slope

Policy #12: If areas designated as 30% or greater natural slope are proven to be less than 30% slope, the minimum parcel size shall be one acre on 0 - 15% slope, and 5 acres on 16-29% slope.

The proposed project conforms to this policy.

Policy #13: Proof that an area is not an excessive slope area can only be made by an on-site inspection.

The proposed project conforms to this policy.

Policy #14: Reducing the percentage of slope below 30% by grading is prohibited, and not acceptable as a means of conforming to the density requirement of Policy 12 for sewage disposal purposes.

The proposed project conforms to this policy.

Policy #15: Areas designated 30% of greater natural slope but proven to be less than 30% slope shall only be developed when a grading plan for roads, acceptable to the Department of Public Works, has been submitted.

The proposed project conforms to this policy.

#### Map 6: Water Quality

Policy #20: Single family residential, light industrial, light commercial, open space, non-profit and nonorganizational in nature recreational uses, commercial/recreational uses, and public or quasi-public uses only may be permitted.

The proposed project will not impede or affect current water quality standards located within or near the project area.

#### Map 7: Flood Hazard

Policy #22: No development may be allowed within the designated floodways, and any development proven outside the designated floodway and within the 100-Year Flood hazard boundary shall be in accordance with the requirements of the County's flood plain management ordinance.

No development has or will occur within the 100-Year Flood hazard boundary.

Policy #24: Single family residential, light industrial, light commercial, open space, non-profit and nonorganizational in nature recreational uses, commercial/recreational uses, and public or quasi-public uses only may be permitted if the requirements of Policy 11 have been met.

The project will meet requirements of both Policy 11 and Policy 24.

#### Map 8: Surface Hydrology

Policy #27: No residential or industrial development shall be allowed on water bodies. Exceptions may be considered for water supply, hydroelectric power generation facilities, public works projects necessary to prevent or stabilize earth movement, erosion, and die enhancement of migratory fish and other wildlife, light commercial, open space, non-profit and non-organizational in nature recreational uses, and commercial/recreational uses.

No development will occur on water bodies.

#### Map 9: Deer Wintering Areas

Policy #28: Single family residential, light industrial, light commercial, open space, non-profit and nonorganizational in nature recreational uses, commercial/recreational uses, and public or quasi-public uses only may be permitted.

The proposed project will not affect deer wintering areas.

#### Map 10: Wildfire Hazard Area

Policy #30: All development proposed within a wildfire hazard area shall be designed to provide safe ingress, egress, and have an adequate water supply for fire suppression purposes in accordance with the degree of wildfire hazard.

The proposed project will meet requirements set forth by 4290 regulations, administered by CAL FIRE. This is reflected in Condition of Approval #4.

#### Map 11: Woodland Productivity

Policy #31: The minimum parcel size shall be one acre on zero to 15 percent slope, and five acres on 16 to 29 percent slope.

The permitted density will not create erosion or sedimentation problems.

The proposed project will not create erosion or sedimentation problems.

Policy #32: Single-family residential, light industrial, light commercial, open space, nonprofit and nonorganizational in nature recreational uses, commercial / recreational uses, and public or quasi-public uses only may be permitted.

The proposed project includes recreational uses which are allowable under this policy.

Policy #33: All land uses, and densities shall be designed so as not to destroy timber productivity on large parcels and high suitability woodland soils. (Class I and II.)

The portion of the property designated at AG-1 has mature apple trees and no other type of development will take place.

#### Map 12: Prime Agricultural Soils

Policy #34: All land uses, and densities shall be designated so as not to destroy timber productivity on large parcels and highly suitable woodland soils. (Class I and II.)

The portion of the property designated at AG-1 has mature apple trees and no other type of development will take place.

#### Scott Valley Plan Consistency Findings

#### Prime Agricultural Land

Policy #1: Only agricultural and public uses may be permitted on prime agricultural soils.

The proposed project has an existing developed portion of prime agricultural soils with mature apple trees. No other development is proposed.

#### **Excessive Slope**

Policy #17: Only agricultural, residential, open space, and small-scale commercial, industrial, recreational uses, and public or quasi-public uses may be permitted.

The proposed and current uses include agricultural, open space, and recreational.

Policy #18: Residential, small-scale commercial, industrial, recreational uses, and public or quasi-public uses may only be permitted when they are clearly compatible with the surrounding and existing uses of the land.

The proposed and current uses include agricultural, open space, and recreational, which are compatible to the surrounding area.

#### Non-Resource Area Policies

Policy #31: Only agricultural, residential, open space, and small-scale commercial, industrial, recreational uses, and public or quasi-public uses may be permitted.

The proposed and current uses include agricultural, open space, and recreational.

Policy #32: Residential, small-scale commercial, industrial, recreational uses, and public or quasi-public uses may only be permitted when they are clearly compatible with the surrounding and planned uses of the land.

The proposed and current uses include agricultural, open space, and recreational, which are compatible to the surrounding area.

Policy #34: If more than one development policy affects the same parcel of land, the most restrictive development policy shall apply, first, followed by the other policies in order of diminishing restrictions.

The development policies contained in the Scott Valley Area Plan (SVAP), which include Prime Agricultural Land, Excessive Slope, and Non-Resource Area policies, are all met.

Policy #36: Safe buildable access must exist to all proposed uses of the land. The access must also be adequate to accommodate the immediate and cumulative traffic impacts of the proposed development.

Access will be improved per Condition of Approval #4.

Policy #37: The policies of this plan shall not apply to developments functioning and legally existing prior to the adoption of this plan.

#### The proposed project conforms to this policy.

#### California Environmental Quality Act (CEQA) Findings

- a) No public agency shall approve or carry out a project for which an EIR has been certified which identifies one or more significant environmental effects of the project unless the public agency makes one or more written findings for each of those significant effects, accompanied by a brief explanation of the rationale for each finding. The possible findings are:
  - 1. Changes or alterations have been required in, or incorporated into, the project which avoid or substantially lessen the significant environmental effect as identified in the final EIR.
  - 2. Such changes or alterations are within the responsibility and jurisdiction of another public agency and not the agency making the finding. Such changes have been adopted by such other agency or can and should be adopted by such other agency.
  - 3. Specific economic, legal, social, technological, or other considerations, including provision of employment opportunities for highly trained workers, make infeasible the mitigation measures or project alternatives identified in the final EIR.
- b) The findings required by subdivision (a) shall be supported by substantial evidence in the record.
- c) The finding in subdivision (a)(2) shall not be made if the agency making the finding has concurrent jurisdiction with another agency to deal with identified feasible mitigation measures or alternatives. The finding in subdivision (a)(3) shall describe the specific reasons for rejecting identified mitigation measures and project alternatives.
- d) When making the findings required in subdivision (a)(1), the agency shall also adopt a program for reporting on or monitoring the changes which it has either required in the project or made a condition of approval to avoid or substantially lessen significant environmental effects. These measures must be fully enforceable through permit conditions, agreements, or other measures.
- e) The public agency shall specify the location and custodian of the documents or other material which constitute the record of the proceedings upon which its decision is based.
- f) A statement made pursuant to Section 15093 does not substitute for the findings required by this section.

## Exhibit A-3: Findings of Fact Regarding Environmental Impacts

#### 1. Introduction

The County of Siskiyou (the "County"), as lead agency under the California Environmental Quality Act Public Resources Code Section 21000, *et seq.* ("CEQA"), prepared an Environmental Impact Report (State Clearing House No. 201692016) for the Kidder Creek Orchard Project (the "Project"). The EIR is a project-level EIR prepared pursuant to CEQA Guidelines Section 15168 and consists of the Draft Environmental Impact Report release on August 7, 2019 (the Draft EIR") with Appendices A through I; the Partially Recirculated Draft Environmental impact Report (the PR-EIR #1") released on May 5, 2022 with Appendices E and J through O; and the Second Partially Recirculated Draft Environmental impact Report (the PR-EIR #1") released on Taft Environmental impact Report (the PR-EIR #2") released on May 5, 2022 and the Final Environmental Impact Report dated August, 2022 (the "Final EIR"). The EIR address the potential environmental effects associated with the Project.

#### a. Project Location

The ±580-acre Project site is located at the west end of South Kidder Creek Road, approximately two miles west of State Highway 3, south of the community of Greenview in the Scott Valley, Siskiyou County, California; T42N, R10W, portions of Sections 1 and 2; T43N, R10W, portions of Sections 35 and 36, Mount Diablo Baseline and Meridian (Latitude 41°31'45.00"N, Longitude 122°57'08.00"W). The Project is located on 10 parcels and as identified by the following Assessor's Parcel Numbers: 025-370-040 and 025-370-380; 024-440-140, 024-440-150, 024-440-310, 024-440-320 and 024-440-330; 024-450-390, 024-450-400 and 024-450-590.

#### b. Project Objectives

The Projective objectives are as follows:

1. Provide improve facilities and accommodations to support and expand ministry.

- 2. Enhance the visual perception of the camp property.
- 3. Maximize the use and experience of water across the property.
- 4. Separate vehicle and pedestrian traffic.
- 5. Create a flexible layout that accommodates phased construction.

#### c. Project Description

The Project presently occupies approximately 333 acres, which area has been used for residential programs for more than 40 years as an existing camp ("Kidder Creek Orchard Camp"), through an existing use permit, to include a maximum daily occupancy

of 165 guests and up to 310 staff and volunteers. The Project would expand the use of the site through a new use permit and increase the Camp to 580 acres in size, increase the occupancy to 944 (guests, staff, and volunteers) and add a number of structures and recreation features, including a second pond and ancillary facilities. The Project would also cause a rezoning of approximately 170 acres from Timberland Production District (TPZ) to Rural Residential Agricultural, 40-acre minimum parcel size (R-R-B-40).

#### d. Purpose of Findings

The purpose of the Findings of Fact and Statement of Overriding Considerations (the "Findings") that follow to satisfy CEQA's requirements as set forth in Public Resources Code Section 21000 et seq., and Sections 15091, 15092, 15093 and 15097 of the CEQA Guidelines associated with approval of the Project. These Findings provide the written analysis and conclusions of the Board of Supervisors (the "Board") of the County regarding the Project's environmental impacts, mitigation measures, alternatives, and the overriding considerations, which, in the Board's judgment justify approval of the Project despite its environmental effects. The Findings are divided into general sections. Each of these sections is further divided into subsections, each of which addresses a particular impact topic and/or requirement of the law.

#### 2. Record of Proceedings

In accordance with PRC §21167.6(e), the record of proceedings for the EIR, findings, alternatives analysis, and ultimate decision on the Project includes the documents identified below:

- The Draft Initial Study/Mitigated Negative Declaration (Kidder Creek Zone Change (Z-14-01) and Use Permit (UP-11-15)), September 2016.
- The Notice of Preparation (NOP) for the preparation of the Draft EIR;
- Public notices issued by the County in conjunction with the Proposed Project;
- All comments submitted by agencies or members of the public during the comment period on the NOP;
- The County's Draft Environmental Impact Report for the Kidder Creek Orchard Camp, December 2019 (including Appendices A through I);
- The County's *Partial Recirculated Environmental Impact Report for the Kidder Creek Orchard Camp,* April 2022 (including Appendices E and J through O);
- The County's Partial Recirculated Environmental Impact Report for the Kidder Creek Orchard Camp, June 2022 (including Appendix E);
- The County's Final Environmental Impact Report for the Kidder Creek Orchard Camp, August 2022
- Any minutes and/or verbatim transcripts of all information sessions, public meetings, and public hearings held by the County in connection with the Proposed Project;

- Any documentary or other evidence submitted to the County at such information sessions, public meetings, and public hearings;
- Any and all resolutions adopted by the County regarding the Proposed Project, and all staff reports, analyses, and summaries related to the adoption of those resolutions;
- Matters of common knowledge to the County, including, but not limited to federal, state, and local laws and regulations;
- Any documents expressly cited in these findings, in addition to those cited above; and
- Any other materials required for the record of proceedings by PRC §21167.6(e).

The documents constituting the record of proceedings are available for review by responsible agencies and interested members of the public by appointment during normal business hours at the offices of the County of Siskiyou, Community Development Department, 806 Main Street, Yreka, CA 96097, who is the custodian for these records. This information is provided in compliance with Public Resources Code § 21081.6(a)(1) and 14 Cal. Code Regs. § 15091(e).

#### 3. Findings and Facts in Support of Findings

The following subsection lists each significant or potentially significant environmental impact by issue area, the facts surrounding the issue area, the mitigation measures identified for each impact in the EIR, and findings in support of the mitigation measures. This discussion does not attempt to describe the full analysis of each environmental impact contained in the EIR. A full documentation of the environmental analysis and conclusions is in the EIR and the Record of Proceedings identified at the end of this document and incorporated herein by reference.

The County has determined the adoption of feasible mitigation measures and alternatives incorporated into the EIR will reduce impacts to some extent, but in one instance the impact will not be reduced to a level that is deemed "less than significant," thus one impact remains Significant and Unavoidable The Statement of Overriding Considerations contains additional information explaining the reasons for the County's decision to approve the Proposed Project despite the significant environmental effect that cannot be mitigated to a less-than-significant level.

#### 3a. Hazards and Hazardous Materials - Wildland Fire Hazards (Impact 3.2.1)

**i. Facts:** A wildfire is an uncontrolled fire spreading through vegetative fuels, posing danger and causing destruction to life and property. The Project is located in an area designated as a Very High Fire Hazard Severity Zone on the 2009 High Fire Severity Zones in the Local Responsibility Area map (CAL FIRE 2009). The California Building Code, Fire Code and Public Rescore Code Section 4291 already contain regulations as to structural safety and the creation of defensible space. However, in

terms of emergency access, the County is requiring two points of access to the Project site. Presently the Camp has a single road access as shown in Figure 6 of the EIR. easements through private property that would enable a second access route to the Project site as also shown in Figure 6. CAL FIRE has judged the proposed second road as adequate secondary access to the camp property. The proposed road would be required to meet current building and fire safety regulations in accordance with the California Building Codes and Public Resource Code Section 4291. CAL FIRE would inspect the road for compliance with all pertinent safety regulations.

**ii. Mitigation measure 8.1:** Prior to the initiation of construction habitable structures for the Proposed Project, an emergency access road will be developed by the Project and approved as to form and function by the California Department of Forest and Fire Protection (CAL FIRE) and the Siskiyou County Public Works Department. Additionally, all CAL FIRE required improvements to existing Project roadways shall be implemented. These roadways and the new access roadway shall be maintained by the Project, verified for compliance of the CAL FIRE roadway safety requirements at the start of each Kidder Creek Orchard Camp recreation season by a CAL FIRE approved wildfire expert, and re-approved on an annual basis or as the County and CAL FIRE determines necessary.

**iii. Findings:** The second proposed route would provide significant ingress and escape abilities and reduce the risk of loss, injury or death to less than significant because it is located on a wholly different portion of the Project site, provides a significant alternative escape/access route and must meet state regulatory standards. The Board finds that the migration measures recommended in the EIR to mitigate the impact of wildland fire hazards, as well as the regulations under the California Building Standards Code and those under Public Resource Code Section 4291 will mitigate the impact of wildland fire to less than a significant level.

#### *3b.* <u>Hydrology and Water Quality – Flood as a Result of a Levee or Dam</u> <u>Failure (Impact 3.3.7)</u>

**i. Facts:** While there are no levees or dams adjacent to or upstream of the Project site, the Project proposes a seven-acre bond which will have a water barrier not to exceed six feet at the spillway point. The State Water Resources Control Board has jurisdiction and the ability to determine the effect on any legal rights as to the diversion and retention of water. The EIR describes the construction of the pond as less than significant on potential flooding with the mitigation measure incorporated by virtue of the design and approval process, including either the involvement of the Dept. of Water Resources, or local requirement for engineered plans.

**ii. Mitigation Measure 9.1:** Prior to any land disturbance activities associated with the construction of the proposed seven-acre pond, the following shall be completed:

1) If the dam necessary to impound the proposed pond is subject to Department of Water Resources, Division of Safety of Dams jurisdiction, proof of full compliance with the required permitting and plan approval shall be provided to the Siskiyou County Community Development Department – Planning Division; or

2) If the dam necessary to impound the proposed pond is not subject to the Department of Water Resources, Division of Safety of Dams jurisdiction, the applicant shall submit plans to the County, stamped by a qualified engineer registered in the State of California, detailing the structural design of the dam. The County will review and approve said plans to ensure that the proposed dam is structurally adequate and is not a hazard. The applicant shall be responsible for paying all costs associated with the County's review of said plans. The County retains the right to hire a third-party engineering firm to review the required plans.

3) Consultation with the State Water Resources Control Board Division of Water Rights to determine if any changes to the existing water rights or any permitting is required for the filling of the pond. If revised water rights and permits are required, proof of full compliance with the required permitting and plan approval shall be provided to the Siskiyou County Community Development Department – Planning Division. All consultation and resulting requirements with the SWRCB shall be provided to the California Department of Fish and Wildlife – Region 1.

**iii. Findings:** The Board finds that the proposed reviews of any pond construction for safety and engineering causes the threat of flood to be reduced to a less than significant level.

#### 3c. <u>Air Quality – Expose sensitive receptors to substantial pollutant</u> <u>concentration (ISS/MND § 4.3)</u>

i. Facts: According to the Project EIR, while the Project is in an area of spare development, the nearest home sites are approximately 600 to 900 feet from the camp entrance. During construction activities, there will likely be a temporary increase of emissions associated with gas and diesel powered construction equipment and machinery. However, the anticipated increased emission would be temporary and not have a significant or long-term impact. The land disturbances would occur as proposed improvements are constructed. Parts of the Project site are classified as being susceptible for erosion and therefore is a potential for fugitive dust during land disturbance activities.

**ii. Mitigation Measure 3.1:** *Prior to construction activities, the project applicant shall submit a Dust Control Plan to the Siskiyou County Air Pollution Control District (SCAPCD). This plan shall ensure that adequate dust controls are implemented during all phases of project construction, including the following:* 

- 1) Water exposed earth surfaces as necessary to eliminate visible dust emissions;
- 2) When grading within 100 feet of any residence, park or other sensitive receptor boundary, utilize pre-soaking with sprinkler or water trucks in addition to normal watering for dust control;
- 3) Suspend grading operations when wind is sufficient to generate visible dust clouds;
- 4) Pave, use gravel cover, or spray a dust agent on all haul roads;
- 5) Impose an on-site speed limit on unpaved roads to 15 mph or lower (this speed must be posted);
- 6) All grading operations shall be suspended when sustained wind speeds exceed 25 mph;
- 7) All exposed surfaces and overburden piles shall be revegetated or covered as quickly as possible;
- 8) If fill dirt is brought to, or stockpiled on, the construction site, tarps or soil stabilizers shall be placed on the dirt piles to minimize dust problems;
- 9) Clean earthmoving construction equipment as needed to ensure that haul trucks leaving the site do not track dirt onto area roadways;
- 10) Cover all trucks hauling soil, sand, and other loose materials and ensure that all trucks hauling such materials maintain at least two feet of freeboard;
- 11) Institute measures to reduce wind erosion when site preparation is completed;
- 12) Install sandbags or other erosion control measure to prevent silt runoff onto public roadways;
- 13) Designate a person or persons to monitor the dust control programs as approved by the SCAPCD, and to order increased watering, as necessary, to prevent the transport of dust off-site. This designee's duties will include holiday and weekend periods when work may not be in progress. A phone number of the applicant's designate contact person shall be included in the Dust Control Plan and updated as necessary.
- 14) The approved Dust Control Plan shall be included on all development plans, including, but not limited to building permit plans and grading plans.

**iii. Findings:** The EIR proposed mitigation measures include the use of water to suppress dust emissions, cessation of operations when visible dust d generated, slower vehicle speeds and revegetation. The Board finds that the migration measures

recommend in the EIR to mitigate the impact on air quality would be reduced to less than significant levels.

#### 3d. <u>Biological Resources – effect on special status plants (ISS/MND §</u> <u>4.4(a))</u>

**i. Facts:** Two populations of a special status plant species, Shasta chaenactis were found during botanical surveys. According to the ISS/MND (The populations were located above the intake area of the proposed 7-acre pond.

#### ii. Mitigation Measure 4.1:

a. A qualified botanist shall survey the area identified as containing the two plant populations. The extent of the plant populations shall be mapped at a legible scale and include setbacks to identifiable natural and/or human-made structures or features. The map shall be provided for review to Planning Division staff. No land disturbances shall occur until said map is reviewed and approved by Planning Division staff. Prior to any land disturbances within 100 feet of the identified plant populations, construction fencing shall be erected to protect the plant populations. The fencing shall be located and secured in a manner that does not adversely impact the plant populations. A qualified biologist shall provide best management practices (BMPs) regarding the placement of construction fencing to ensure that the plant populations are not adversely impacted.

b. Interpretative signage shall be placed in proximity to the plant populations to educate camp staff and visitors regarding the plants status as a special status species. A description of the plants habitats and illustrations or photographic images of the plant shall be included on the signage. A minimum of one sign shall be placed at each of the identified plant populations. The proposed signage shall be submitted to Planning Division staff for review and approval.

**iii. Findings:** The proposed mitigation measures including marking the area of the plants, the construction of protective fencing and incorporation of BMP's to provide warnings, separation space and physical protection to the Shasta chaenactis. The Board finds that the migration measures recommend in the EIR would reduce the impact of the Project to a less than significant level on the plant species.

#### 3e. <u>Biological Resources – effect on special status species (ISS/MND §</u> <u>4.4(a))</u>

**i. Facts:** During wildlife surveys at the Project site, a Pacific Fisher (Martes pennant) was identified near the camp entrance and an active osprey (Pandion haliaetus) was identified in a Douglas fir tree near the existing pond.

**ii. Mitigation measure 4.2:** Regarding Pacific Fishers (Martes pennant), the following mitigation measure shall be implemented:

a. Land disturbance and construction activities that involve the removal of vegetation shall take place outside of the Pacific fisher denning period of March through August, when the female Pacific fisher and kits are vulnerable to incidental take while residing in tree dens or ground dens in the area; or

b. If construction or land disturbance activities that involves the removal of vegetation takes place during the denning season (March through August), preconstruction surveys shall be completed by a qualified wildlife biologist to ensure that construction activities do not adversely impact denning fishers. The survey shall take place no more than one week prior to vegetation removal associated with construction or land disturbance activities. If an active den is discovered during the survey, no vegetation shall be removed within 375 feet of the den until the fishers have vacated the den. The results of the pre-construction survey shall be sent to the CA Department of Fish and Wildlife, Attn: CEQA, 601 Locust Street, Redding, CA 96001.

**Mitigation measure 4.3:** To reduce potential impacts to Pacific Fishers (Martes pennant) from poisoning due to the eating of dead or dying rodents exposed to rodenticides, no rodenticides shall be used to control the proliferation of rodents.

**iii. Findings:** The Board finds that the mitigation measures recommended in the EIR during land disturbance and construction activities to provide a safe zone around the Pacific Fisher during vulnerable times, as well as the banning of rodenticides at all times, would reduce the impact of the Project to a less than significant level on the Pacific Fisher.

#### 3f. <u>Biological Resources – effect on the movement of fish and wildlife</u> (ISS/MND § 4.4(d))

**i. Facts:** The EIR observes that existing habitat provides suitable foraging and nesting opportunities for raptors and other migratory birds. Both raptors and migratory birds are protected under the Migratory Bird Treaty Act (MBTA) and may be impacted by project implementation should they be present. Further all native breeding birds (except game birds that are in-season), regardless of their listing status, are protected under the MBTA. There are numerous trees located within the project site that have the potential to support nesting activity. Trees removed during the nesting season as a result of project implementation could result in direct impacts to the special-status avian species and other nesting birds should they be resent.

**ii.\_Mitigation Measure 4.4:** In order to avoid impacts to nesting migratory birds and/or raptors, including osprey (Pandion haliaetus), protected under California Fish and Game Code Section 3503, one of the following shall be implemented:

a. Vegetation removal associated with construction of driveways, structures, and residences shall be limited to September 1 through January 31 when birds are not nesting; or

b. If vegetation removal will occur during the avian breeding season of February 1 through August 31, a survey for nesting migratory birds shall be completed by a qualified biologist no more than one week prior to vegetation removal associated with construction of driveways and residences. If an active nest is located during the survey, no vegetation shall be removed until the young have fledged, as determined through additional monitoring by a qualified biologist. The results of the nesting bird survey(s) shall be sent to the Department at: California Department of Fish and Wildlife, Attn: CEQA, 601 Locust Street, Redding, CA 96001.

**iii. Findings:** The Board finds that the mitigation measures recommended in the EIR address the nesting and foraging activities, would reduce the impact of the Project to a less than significant level as to the movement of migratory birds.

#### 3g. <u>Biological resources – effect on any riparian habitat or other sensitive</u> <u>natural community (ISS/MND § 4.4(b))</u>

**i. Facts:** The project site is traversed by Kidder Creek in the northwest portion of the site. Additionally, the Barker Irrigation Ditch, a constructed pond, a number of ephemeral waterways, and seasonally wet meadow are located on the site. The Department of Fish and Wildlife further advised that a 150-foot buffer around all onsite waterways, wetlands and floodplain (whichever is greatest) would provide sufficient protection for riparian resources.

#### ii. Mitigation measures 4.5 4,6 and 4.7

4.5: Where structures, buildings, or other land disturbing activities are proposed to be located less than 150 feet from a naturally occurring waterway or water body, the following shall be completed:

a) A stormwater pollution prevention plan (SWPPP), completed by a Qualified Storm Water Pollution Prevention Plan Developer (QSD), shall be submitted to the Siskiyou County Community Development Department – Planning Division for review and approval. The SWPPP shall be developed to the same standards that would be required for Construction General Permit; and b) Stormwater associated with newly created impervious surfaces shall be retained, detained, or directed away from said waterways or water bodies.

4.6: Jurisdictional Waters of the United States, as regulated by the US Army Corps of Engineers (USACE) under Section 404 of the Clean Water Act, shall be avoided; or If avoidance is not possible, an application for a Section 404 permit shall be approved by the USACE prior to any land disturbance activities that would result in the dredge, fill, or alteration of hydrology to any jurisdictional waters. Where avoidance is not possible measures shall be implemented to minimize unavoidable impacts, restoration procedures, and compensatory creation or enhancement to ensure no net loss of wetland extent or function.

4.7: A no-disturbance buffer of 150-feet from the edge of a bank, edge of the floodplain, or outer edge of the riparian dripline shall be stablished to the specifications of the California Department of Fish and Wildlife (CDFW). The Project shall result in no let loss of riparian habitat.

**iii. Findings:** The Board finds the proposed mitigation measure addresses potential pollution that may be caused by nearby development through an SWPPP and further that potential waterways created artificially shall be directed away from the riparian habitat.

#### 3h. Biological resources – effect on any wetlands (ISS/MND § 4.4(c))

**i. Facts:** A wetlands survey was prepared for the Project. A figure of the Project's pond, drainage and determined wetlands is as shown in Figure 4.4.1 of the ISS/MND. Further, a wetlands survey was completed (attachment C to the ISS/MND). Potential wetlands were determined to exist at the Project site.

**ii. Mitigation measures:** As set forth in section 3g above.

**iii. Findings:** The Board finds that the proposed mitigation measures address the impact of the Project on potential wetlands provide sufficient consideration to protecting the wetlands both in terms of land disturbance activities by requiring the necessary permits in order to alter the hydrology, and by controlling the potential artificial runoffs and contaminants to the wetlands. These measures will mitigate the impact of Project development in the area of the wetlands to a less than significant level.

#### 3i. <u>Cultural resources</u>

**i. Facts:** The project site was visited by Resource Management archaeologists in 2010 and 2013. No prehistoric or historic archaeological sites were identified during the surveys. Nonetheless, it may be possible that ground disturbances during project development may cause discovery or impact on subsurface historical resources,

archaeological resources, paleontological resources, Native American or early European burial sites and "tribal cultural resources".

#### ii. Mitigation measures:

MM 5.1: If, during the course of project implementation, cultural resources (i.e., prehistoric sites, historic features, isolated artifacts, and features such as concentrations of shell or glass) are discovered, all work shall cease in the area of the find, the Siskiyou County Community Development Department – Planning Division shall be immediately notified, and a professional archaeologist that meets the Secretary of the Interior's Professional Qualifications Standards in prehistoric or historical archaeology shall be retained to determine the significance of the discovery. The County shall consider mitigation recommendations presented by a professional archaeologist and implement a measure or measures that the County deems feasible and appropriate. Such measures may include avoidance, preservation in place, excavation, documentation, curation, data recovery, or other appropriate measures.

*MM 5.2: If, during the course of project implementation, paleontological resources (e.g., fossils) are discovered, all work shall cease in the area of the find, the Siskiyou County Community Development Department – Planning Division shall be immediately notified, and a qualified paleontologist shall be retained to determine the significance of the discovery. The County shall consider the mitigation recommendations presented by a professional paleontologist and implement a measure or measures that the County deems feasible and appropriate. Such measures may include avoidance, preservation in place, excavation, documentation, curation, data recovery, or other appropriate measures.* 

*MM* 5.3: If, during the course of project implementation, human remains are discovered, all work shall cease in the area of the find, the Siskiyou County Community Development Department – Planning Division shall be immediately notified, and the County Coroner must be notified, according to Section 5097.98 of the California Public Resources Code and Section 7050.5 of the California Health and Safety Code. If the remains are determined to be Native American, the coroner will notify the Native American Heritage Commission, and the procedures outlined in California Code of Regulations Section 15064.5(d) and (e) shall be followed.

**iii. Findings:** Upon discovery of any impacted cultural resources, contact of a professional archaeologist, paleontologist, County Coroner, and any mitigation measures so then recommended upon discovery, would reduce the impacts to a less than significant level.

#### 3j. Geology and soils – erosion (ISS/MND Impact 4.6(d))

**i. Facts:** The Natural Resource Conservation Service has identified the Project site as containing soil types that exhibit a low or moderate potential for water erosion. Limited land disturbances from future development of single family residences and residential accessory structures on the proposed parcels. Nevertheless, in order to address potential impacts due to wind and water erosion the EIR suggests the proposed mitigation measure.

#### ii. Mitigation measure:

(6.1) The applicant shall either revegetate soils disturbed by land clearing for construction of improvements or provide and maintain an adequate ground cover within these disturbed areas. Adequate ground cover may be accomplished through paving and/or laying down wood chips, shredded bark, or similar material(s). If construction activities are suspended for six (6) or more months, disturbed soils shall be revegetated or adequately covered until construction activities resume. Upon completion of construction activities, soils shall be revegetated or adequately covered until construction shall be completed with plants native to the area.

**iii. Findings:** The proposed rehabilitation of disturbed land by revegetation and other types of natural ground cover and by covering the ground is sufficient to reduce the impacts of the Project on soil erosion to a less than significant level.

# 3k. Hydrology and Water Quality – expose people or structures to loss, injury or death as a result of flooding, including a failure of a level or dam (ISS/MND Impact 4.9(i))

**i. Facts:** The project includes an existing pond and a proposal to create a second larger, 7-acre pond. The applicant intends on designing the pond to be under the jurisdictional threshold of what is considered a dam by the Department of Water Resources, Division of Safety of Dams. To address proper design concerns, and avoid a potential incident of a dam failure, the EIR proposes mitigation measure 9.1.

#### ii. Mitigation measure:

Prior to any land disturbance activities associated with the construction of the proposed seven-acre pond, the following shall be completed:

1) If the dam necessary to impound the proposed pond is subject to Department of Water Resources, Division of Safety of Dams jurisdiction, proof of full compliance with the required permitting and plan approval shall be provided to the Siskiyou County Community Development Department – Planning Division; or 2) If the dam necessary to impound the proposed pond is not subject to the Department of Water Resources, Division of Safety of Dams jurisdiction, the applicant shall submit plans to the County, stamped by a qualified engineer registered in the State of California, detailing the structural design of the dam. The County will review and approve said plans to ensure that the proposed dam is structurally adequate and is not a hazard. The applicant shall be responsible for paying all costs associated with the County's review of said plans. The County retains the right to hire a third-party engineering firm to review the required plans.

3) Consultation with the State Water Resources Control Board Division of Water Rights to determine if any changes to the existing water rights or any permitting is required for the filling of the pond. If revised water rights and permits are required, proof of full compliance with the required permitting and plan approval shall be provided to the Siskiyou County Community Development Department – Planning Division. All consultation and resulting requirements with the SWRCB shall be provided to the California Department of Fish and Wildlife – Region 1.

**iii. Findings:** The Board finds that the proposed reviews of any pond construction for safety and engineering causes the threat of flood to be reduced to a less than significant level.

**3I.** Noise – exposure of persons to noise in excess of standards established in the local general plan or other noise ordinances/regulations (ISS/MND 4.12(a), DEIR Section 3.4

**i.** Facts: The two Recirculated Draft Environmental Reports incorporate the most recent revisions to CEQA noise guidelines. There are two categories of noise impacts: construction and operational. During Project construction, heavy equipment would be used for grading, excavation, paving and building construction. Noise levels very dependent on the type of equipment used. The increase in construction noise would be temporary however, the EIR proposed limiting construction activities to specified hours which are traditional construction times.

Operationally, noise sources attributed to the camp include camp guests and employees speaking and noises associated with camp activities. Additionally, the Project also proposes two amphitheaters. The proximity of the amphitheaters are indicated as being 1,100 feet and 1,800 feet from the nearest residence, as indicated in the 2<sup>nd</sup> Partial Recirculated DEIR under Impact 3.4.1. The proposed decibel limits (the average acoustic energy content of noise for a stated period of time) include a 45 dB Leq for nighttime hours and 60 db Leq for operational hours. The 2<sup>nd</sup> Partial Recirculated DEIR (at Section 3.4.4) sets for the regulatory framework as to acceptable noise levels and that the proposed mitigation measures meet those standards.

#### ii. Mitigation measures:

(12.1): During project site development construction activities shall be limited to 7:00 a.m. to 7:00 p.m. Monday through Friday, and from 8:00 a.m. to 6:00 p.m. on Saturdays. Construction activities are prohibited on Sundays and federal holidays. This condition shall be noted on Building Permits documents and any Improvement Plans required for this project.

(12.2): The use of loud or amplified sound (i.e. music, stereo equipment, public address (PA) systems, etc.) shall be limited to 8:00 AM to 10:00 PM Monday through Saturday, and 9:00 AM to 10:00 PM Sunday and National and State-recognized holidays. Noise shall be limited to 60 dB Leq at the boundaries of the project site during the hours listed above and 45 dB Leq at all other times

**iii. Findings:** Implementation of the mitigation measures would limit construction noise levels to times that are reasonable and at levels that are acceptable by regulatory standards. The proposed mitigation measures reduce the construction and operational noise impacts to a less than significant level.

#### 3m. Noise - Nighttime noise levels

**i. Facts:** The camp is generally expected to operate during daylight hours and does not propose any nighttime activities. The overwhelming majority of project traffic is predicted to occur during daytime hours. However, to the extent that any nighttime noise is generated by traffic, then the EIR proposes that traffic to the camp be restricted to 7 am at the earliest and 10 pm at the latest.

#### ii. Mitigation measures:

The Project shall enforce the following in order to limit the potential for nighttime noise disturbances.

• Camper pick up and drop off hours shall be set to avoid the need for traffic on South Kidder Creek Road between the hours of 10 pm and 7 am. All other camp traffic should be limited to daytime hours to the maximum extent practical.

• Quiet periods between the hours of 10 pm and 7 am shall be established and strictly enforced by camp personnel.

**iii. Findings:** To the extent that the Project does not contemplate nighttime activities and that otherwise there may be a possibility of traffic noise during the nighttime, the proposed mitigation measures reduce the impact of a nighttime noise level to a less than significant level.

# **3n.** Noise – traffic noise levels and cumulative noise impact (Impact 3.4.1.and Impact 3.4.6)

i. **Facts:** Generally, traffic that is generated by the Project is expected to increase based on an assumed 844 persons at the Camp if the Project proceeds. According to the 2<sup>nd</sup> Partial Recirculated DEIR, a peek Saturday Project trip generation would be 1,448 daily trips. While generally the increase in noise would remain below the Siskiyou County exterior noise standard applicable to residential uses, nonetheless, the predicted increases in traffic noise levels at the nearest residences to South Kidder Creek Road could exceed 5 dbA significance. , the noise impact on those residences is significant. Further, the 2<sup>nd</sup> Partial Recirculated DEIR identifies that off-site mitigation measures, including reduction in posted speed limits relocation of the road way or residences or off-site noise barriers are infeasible.

#### II. Mitigation measures: None.

**iii. Findings:** The Board finds that the impact of traffic noise on nearby residences is significant and unavoidable. See the Statement of Overriding Considerations.

#### 4. Findings of Unavoidable Significant Adverse Effects

The following significant adverse effects of the Project with respect to Noise are found to be unavoidable despite the adoption by the Board of all feasible mitigation measures identified in the Final EIR:

The project would result in a substantial and permanent increase in ambient noise levels due to the noise produced by traffic increases. And, cumulatively, the Project, when considered with future development, is likely to have a significant cumulative impact due to traffic noise sources.

#### 5. Consideration of Project Alternatives

**5a. Introduction:** Section 15125.5(f) of the CEQA Guidelines requires that an EIR include a "reasonable range of alternatives to the project, or to the location of the project, which would avoid or substantially lessen any significant effects of the project." Based on the analysis in the EIR, the Project would be expected to result in significant and unavailable impacts to Noise. The EIR alternatives were designed to avoid or reduce these significant unavoidable impacts, and to further reduce impacts that were found to be less than significant.

These alternatives were analyzed in the EIR, each of which are summarized below and described in more detail in Chapter 4 of the Draft EIR.

The Board has revised the significant impacts associated with the reasonable range of alternatives as compared to the Project, and in evaluating the alternatives has also considered each alternative's feasibility, taking into account a range of economic, environmental, social, legal and other facts. In evaluating the alternatives, the Board has also considered the important facts listed in the Statement of Overriding Considerations listed in Section 6 below.

**5b.** Alternative Project No. 1 (No Project Alternative): CEQA Guidelines § 15126.6(e) requires the "No Project" alternative be evaluated along with its impacts.

i. Description of the No Project Alternative: The Project site would not be further developed, and the site would remain as it currently exists with an occupancy maximum of 310 persons. The No Project Alterative would eliminate the operational impacts of the camp including those impacts on wildfire hazards, noise, biological resources and hydrology. The significant and unavoidable impact of noise due to increased traffic would not occur. The No Project alternative is environmentally superior to the Project because it avoids or substantially lessens the Project's significant and unavoidable impact associated with traffic and noise.

**ii. Findings:** The Board rejects the No Project Alternative or the following reasons: The No Project alternative would not accomplish any of the basic project objectives section forth in Section 1b above. The camp would remain operating under the existing permit and therefore the expansion of the ministry would be prohibited and none of the other remaining project objects could be developed.

#### 5c. Alternative Project No. 2 (No Pond Alternative)

**i.** Description of the No Pond Alternative: Under this Alternative, the Project would be as proposed except that the 7-acre pond would not be constructed. The area where the pond would be located would remain in its current state, but the remainder of the Project would be developed. In terms of both noise and traffic, the Draft EIR found that the noise from pond activities would be eliminated but insofar as even the proposed pond would remain within a reasonable range of ambient noise, the elimination of the pond itself and the effect on noise would not be significant. Further, the traffic noise from 844 occupants would still be a significant, unmitigated effect, at certain peek times.

**ii. Findings:** The Board find that this alternative would be insufficient to address the noise element as to traffic as there would be no change in the increased occupancy number. Further, the pond itself does not create any environmental impacts that cannot be mitigated to a less than significant level. Further, the pond itself is one of the goals of the Project to maximize the use and experience of water activities. The Board therefore rejects the No Pond alternative.

#### 5d. Alternative Project No. 3 (Reduced Project Development Alternative)

i. Description of the Reduced Project Development Alternative: Under this Alternative, the physical development of the Project would be as proposed (including the proposed pond) but occupancy would be reduced to a maximum of 622 persons instead of 844 persons, with a corresponding reduction in accommodations. The development of the project would not change the hydrology impact of the Project significant because the development of the seven-acre pond would remain even though a smaller number of new buildings and RV parking areas would likely result. However, the overall demand for water would be less and thus this Alternative results in a superior project. As to noise, the reduction in traffic to 622 would not result in a significant impact and thus is a superior project in terms of noise (the EIR estimating 729 new trips on a Saturday as opposed to 1,110 trips under the proposed Project). Overall, this alternative project would still meet a majority of the Project's objectives.

**ii. Findings:** The Board rejects this finding because the expanded occupancy is a prime reason for the Project itself. The environmental impact of Saturday morning traffic noise is addressed in the Statement of Overriding Considerations and the impact, while significant on Saturday mornings, does not outweigh the benefits of a fully expanded camp to support and expand the ministry of which the proposed acreage and facilities are otherwise sufficient to support.

#### 6. Statement of Overriding Considerations.

The Board adopts and makes this statement of overriding considerations concerning the project's unavoidable significant impacts to explain why the project's benefits override and outweigh its unavoidable impacts.

The Board has carefully balanced the benefits of the Project against any adverse impacts identified in the EIR that could not be feasibly mitigated to a less than significant level. Notwithstanding the identification and analysis of impacts that are identified in the EIR as being significant and which have not been eliminated, lessened or mitigated to a level of insignificance, the Board, acting pursuant to CEQA Guidelines Section 15092 and 15093, hereby determines that remaining significant effects on the environment found to be unavoidable in Section 4 above, are acceptable due to overriding concerns described below. Specifically, the benefits of the Project outweigh the unmitigated adverse impacts and the Project should be approved.

Based on the objectives identified in the proposed Project, and through public participation, the Board has determined that the Project should be approved, and any remaining unmitigated environmental impacts attributable to the Project are outweighed by the following specific environmental, economic, fiscal, social, housing and other overriding considerations each one being a separate and independent basis upon which

to approve the Project. Substantial evidence in the record demonstrates the County would derive the following benefits from adoption and implementation of the Project:

1. The Project would provide significantly enhanced recreational, camping and ministry opportunities to several hundred more youth during the summer season, which is a significant social benefit of the Project.

2. Prior participants at the camp has stated that the camp provided a healthy place to have healthy experiences and that the Project and is a positive atmosphere for fostering grown in youth, thus the camp provides a significant positive social impact to the County.

3. The camp will bring increased economic vitality to the area because of the increased employment opportunities through staffing openings that will be required to manage the camp and campers.

4. The Project includes a zone change from Timberland Production to Rural Residential Agriculture that more appropriately reflects the use of the land.

5. The Project will include and clarify specific total limitations on guests, staff and volunteers, not just guests thus the Project will more clearly delineate camp occupancy than presently permitted.

6. The Project enhances local infrastructure by offering venues for weddings, birthdays, religious functions, concerts, horse clinics, training events that do not otherwise exist in the vicinity of the site.

Based on the detailed findings made above, the Board hereby finds the economic and social considerations outweigh the remaining environmental effects of approval and implementation of the Project, and the Board hereby concludes that the Project should be approved.



# **COUNTY OF SISKIYOU**

COMMUNITY DEVELOPMENT DEPARTMENT Building ♦ Environmental Health ♦ Planning 806 South Main Street· Yreka, California 96097 Phone: (530) 841-2100 · Fax: (530) 841-4076 www.co.siskiyou.ca.us

BILL NAVARRE, INTERIM DIRECTOR

#### NOTICE OF INTENT TO ADOPT A MITIGATED NEGATIVE DECLARATION FOR THE KIDDER CREEK ORCHARD CAMP ZONE CHANGE (Z-14-01) AND USE PERMIT (UP-11-15)

**NOTICE IS HEREBY GIVEN** that Siskiyou County Planning invites public review and comment on the environmental documents prepared for the Kidder Creek Orchard Camp Zone Change (Z-14-01) and Use Permit (UP-11-15). The public review period begins on September 7, 2016, and ends on October 6, 2016. The Initial Study and all attachments are available for review on the County of Siskiyou's website at <a href="http://www.co.siskiyou.ca.us">www.co.siskiyou.ca.us</a> in the Planning Division's public documents section found at: <a href="http://www.co.siskiyou.ca.us/page/planning-division">www.co.siskiyou.ca.us/page/planning-division</a>. Written comments concerning the project and the environmental documents will be accepted until 5:00 P.M. on October 6, 2016, at Siskiyou County Community Development - Planning Division, 806 South Main Street, Yreka, California, 96097. The documents are posted in the County Clerk's Office and are also available at Siskiyou County Community Development.

**Project Location and Description:** The approximately 580-acre project site is located at the west end of S. Kidder Creek Road, approximately 2 miles west of State Hwy 3, south of the community of Greenview in the Scott Valley, Siskiyou County, California; T42N, R10W, portions of sections 1 and 2; T43N, R10W, portions of sections 35 and 36, Mount Diablo Baseline & Meridian (Latitude 41°31'45.00"N, Longitude 122°57'08.00"W). The project consists of a proposed rezone of approximately 170 acres and a proposed use permit to increase the capacity of the existing organized camp. The rezone would reclassify 170 acres from Timberland Production District (TPZ) to Rural Residential Agricultural, 40-acre minimum parcel size (R-R-B-40). The use permit application is to increase the allowable occupancy at the camp from 165 guests to a total occupancy of 844 (guests, staff, and volunteers), increase the physical size of the camp from 333 acres to 580 acres, and add a number of structures, recreation features, including a second pond and ancillary facilities. The proposed expansion is expected to occur over a twenty year period.

Public hearing notices identifying the date, time, and place of the Planning Commission and Board of Supervisors meetings will be distributed, posted, and/or published at least 10 days in advance of any public hearings. If you challenge either the proposed project or the project's environmental documents in court, you may be limited to raising only those issues raised during the public review period or in written testimony delivered to Siskiyou County Community Development – Planning Division, prior to the public hearing, or in oral or written testimony submitted during the public hearing. If substantial evidence has been presented demonstrating a more appropriate environmental determination than the one that has been recommended, the decision making body may require and/or approve an alternative environmental determination pursuant to the requirements of the California Environmental Quality Act.

For more information regarding the proposed project or the public hearing, please contact Brett Walker, Senior Planner at the Siskiyou County Community Development Department, at (530) 841-2100.

BILL NAVARRE, INTERIM DIRECTOR COMMUNITY DEVELOPMENT DEPARTMENT

ENVIRONMENTAL HEALTH William Navarre, Deputy Director Telephone: (530) 841-2100 Fax: (530) 841-4076 EXHIBIT C



# **COUNTY OF SISKIYOU**

COMMUNITY DEVELOPMENT DEPARTMENT Building Environmental Health Planning 806 South Main Street Yreka, California 96097 Phone: (530) 841-2100 · Fax: (530) 841-4076 www.co.siskiyou.ca.us/page/community-development

**STEPHEN KOLPACOFF, MD** PUBLIC HEALTH OFFICER H

Siskiyou County

AUG 30 2018

Deputy

VACANT, DIRECTOR

August 31, 2018 Notice of Preparation of a Draft Environmental Impact Report for the Kidder Creek Orchard Camp Project Application Nos. Z-14-01 and UP-11-15

The Proposed Project includes a request to expand the use of the site and requires a new use permit (UP-11-15). The Project also includes a request for a zone change (Z-14-01) to rezone approximately 170 acres from Timberland Production District (TPZ) to o Rural Residential Agricultural, 40-acre minimum parcel size (R-R-B-40). The expanded use permit would allow an increase of allowable occupancy at the camp from 310 to a total occupancy of 844 (guests, staff, and volunteers), an increase the physical size of the camp from 333 acres to 580 acres, and the addition of a number of structures and recreation features, including a second pond and ancillary facilities. The project would be developed over a 20-year period.

Section 15063(b) of the State Guidelines for the California Environmental Quality Act (CEQA) requires that, if during the Initial Study analysis, the lead agency determines that there is substantial evidence that any aspect of the project may cause a significant effect on the environment, the lead agency shall prepare an EIR. As a result of comments received by the County on the Draft Initial Study completed for the Proposed Project, the County determined that an EIR level of analysis was required by specific impact areas. Those areas include agriculture, hazards, noise, traffic, and water.

The County is inviting public comments regarding the scope and content of the environmental information to be included in the EIR. Any comment from a public agency shall address the scope and content of environmental information that is relevant to the agency's statutory responsibilities, as required by Section 15082(b) of the CEQA Guidelines. Written comments may be submitted at any time during the public notice period, **beginning on August 31, 2018 and ending at 5:00 PM on September 29, 2018**. Please address all comments to:

> Kidder Creek Orchard Camp Project Attn: Christy Cummings Dawson, Deputy Director Siskiyou County Planning Division 806 South Main Street Yreka, CA 96097

Or email to: cdawson@co.siskiyou.ca.us – please include a subject heading such as "Kidder Creek Orchard Camp EIR NOP comments". It is not necessary to comment more than once. All comments will be considered during the preparation of the EIR.

In addition, a Scoping Meeting to hear comments will be held on Thursday, September 13, 2018, from 4:00 PM to 6:00 PM

The Scoping Meeting will be held at: Town of Fort Jones Town hall 11969 East Street, Fort Jones, CA 96032

(If you have questions or concerns regarding the Scoping Session, please email cdawson@co.siskiyou.ca.us or telephone at (530) 842-8206.)

BUILDING Michael Crawford, Deputy Director Telephone: (530) 841-2100 Fax: (530) 842-0111 ENVIRONMENTAL HEALTH Rick Dean, Deputy Director Telephone: (530) 841-2100 Fax: (530) 841-4076 PLANNING Christy Cummings Dawson, Deputy Director Telephone: (530) 842-8206 Fax: (530) 841-4076

#### EXHIBIT C

#### **Project Information**

#### Project Name

Kidder Creek Orchard Camp Zone Change (Z-14-01) and Use Permit (UP-11-15)

#### **Project Location**

The Project site is located on 580-acres at the west end of South Kidder Creek Road, approximately 2 miles west of State Hwy 3, south of the community of Greenview in the Scott Valley, (Assessor Parcel Numbers (APNs) 025-370-040 and 380; 024-440-140, 150, 310, 320 and 330; 024-450-390, 400 and 590).

#### **Project Description**

The Proposed Project includes a request to expand the use of the site and requires a new use permit (UP-11-15). The use permit application requests the increase of allowable occupancy at the camp from 165 guests to a total occupancy of 844 (guests, staff, and volunteers), increase the physical size of the camp from 333 acres to 580 acres, and add a number of structures, recreation features, including a second pond and ancillary facilities.

The Project also includes a request for a zone change (Z-14-01) to rezone approximately 170 acres from Timber Production District (TPZ) to o Rural Residential Agricultural, 40-acre minimum parcel size (R-R-B-40).

As stated above, the Project proposes an increase of allowable occupancy at the camp from 165 guests to a total occupancy of 844 (guests, staff, and volunteers), an increase the physical size of the camp from 333 acres to 580 acres, and the addition of a number of structures, recreation features, including a second pond and ancillary facilities.

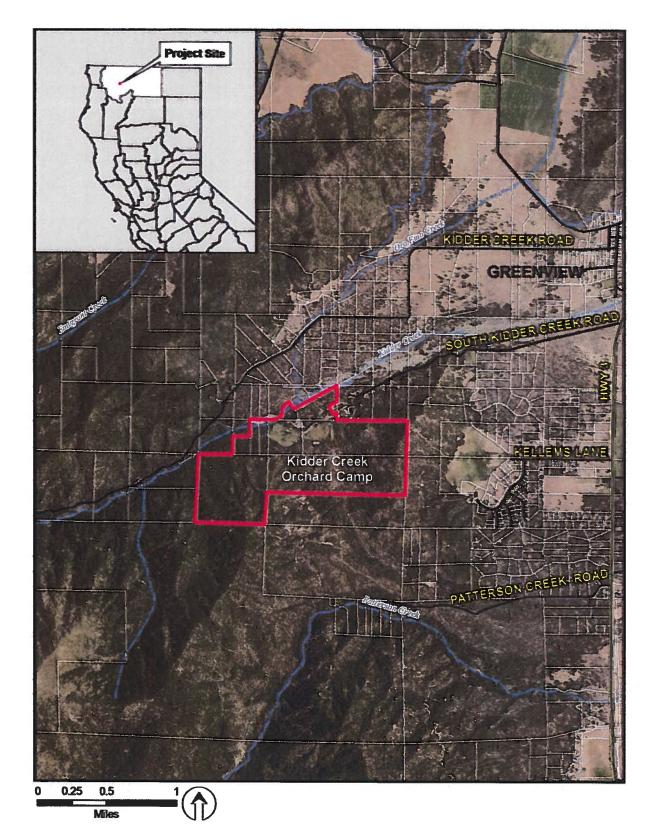
The Project includes four major facilities to be constructed and several minor facilities such as those associated with the High Adventure Camps, and Basecamps. Major facilities (with reference number for table below) include:

- 1. Welcome Center and Dining this building would create new office space, dining hall, and restroom.
- 2. Equestrian Center this building would provide new horse facilities for Ranch Camp.
- 3. Cabins for Pines/Ranch Camp these are new winterized buildings.
- 4. Staff housing/ Adult Retreat Centers these buildings are being proposed, but further study will be needed to determine if Kidder Creek will move forward with these plans. This EIR assumes that these structures will be built.

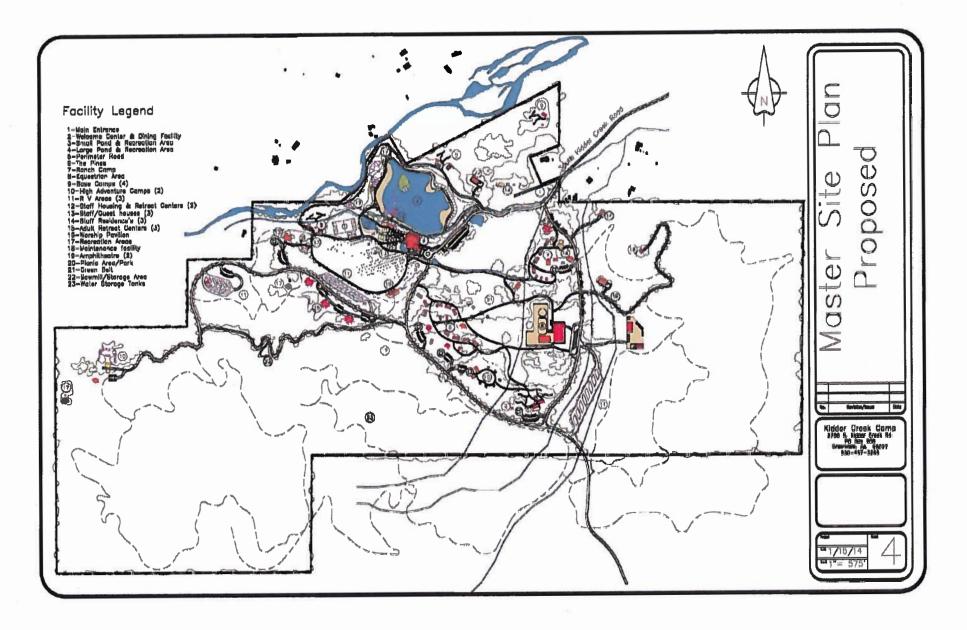
#### Probable Environmental Effects and Scope Of The EIR

On September 9, 2016, the Kidder Creek Orchard Camp Zone Change (Z-14-01) and Use Permit (UP-11-15) Draft Initial Study/Mitigated Negative Declaration (SCH#2016092016) was circulated by the County for a 30-day public review period. The County received 233 letters and post cards commenting on the IS/MND. As a result of comments on the Draft IS/MND, the County determined that an EIR level of analysis was required for specific impact areas. (Available at

<u>https://www.co.siskiyou.ca.us/page/planning-division</u>) Those areas include Agriculture: loss of timber resources, Hazards: wildland fires, Noise: construction noise, project noise, Traffic: emergency access, roadway safety, traffic increase traffic, and Water: water quality, stream diversion/water allocation usage).



Location Map



**Proposed Project Master Site Plan** 

#### FILED

Siskiyou County

### AUG 07 2019 LAURA BYNUM, CLERK

#### NOTICE OF AVAILABILITY

ENDORSED-W. WILLINGHAM

### FOR THE

#### DRAFT ENVIRONMENTAL IMPACT REPORT FOR THE KIDDER CREEK ORCHARD CAMP PROJECT

#### August 7, 2019

LEAD AGENCY: County of Siskiyou 806 South Main Street Yreka, CA 96097

**PROJECT TITLE:** Kidder Creek Orchard Camp Zone Change (Z-14-01) and Use Permit (UP-11-15)

**PROJECT LOCATION:** The Project site is located on 580-acres at the west end of South Kidder Creek Road, approximately 2 miles west of State Hwy 3, south of the community of Greenview in the Scott Valley, (Assessor Parcel Numbers (APNs) 025-370-040 and 380; 024-440-140, 150, 310, 320 and 330; 024-450-390, 400 and 590).

CONTACT INFORMATION: Planning Department County of Siskiyou 806 South Main Street Yreka, CA 96097 530-841-2100 planning@co.siskiyou.ca.us

**PROJECT DESCRIPTION:** The Proposed Project includes a request to expand the use of the site and requires a new use permit (UP-11-15). The Project also includes a request for a zone change (Z-14-01) to rezone approximately 170 acres from Timberland Production District (TPZ) to Rural Residential Agricultural, 40-acre minimum parcel size (R-R-B-40). The expanded use permit would allow an increase of allowable occupancy at the camp from 310 to a total occupancy of 844 (guests, staff, and volunteers), an increase in the physical size of the camp from 333 acres to 580 acres, and the addition of a number of structures and recreation features, including a second pond and ancillary facilities. The project would be developed over a 20-year period.

**POTENTIALLY SIGNIFICANT ENVIRONMENTAL EFFECTS:** Analysis of the proposed Project determined that there were potentially significant impacts related to air

#### EXHIBIT C

quality, special status species, cultural resources, erosion, flooding, hazards, noise, and wildfires. However, mitigation measures provided in the Initial Study and the Draft EIR reduce these potential impacts to a less than significant level. As stated in the Initial Study, the site is not listed as a hazardous materials site enumerated under Government Code Section 65962.5.

**PUBLIC REVIEW PERIOD:** The 45-day public review period for the Draft Environmental Impact Report will commence on August 7, 2019 and ends on September 20, 2019 for any interested and concerned individuals and public agencies to submit written comments on the document. Copies of the Draft EIR are available for review at the following locations:

- Siskiyou County Community Development Department, 806 South Main Street, Yreka, California
- Fort Jones Library, 11960 East Street, Fort Jones, California
- Online at: <u>https://www.co.siskiyou.ca.us/community-</u> <u>development/page/kidder-creek-orchard-camp</u>

**PUBLIC MEETINGS:** The County of Siskiyou will consider the certification of the EIR at future meetings of the Planning Commission, and the Board of Supervisors, to be determined.

# Notice of Availability of the Partial Recirculated Draft Environmental Impact Report for the Kidder Creek Orchard Camp

#### Kidder Creek Orchard Camp Zone Change (Z-14-01) and Use Permit (UP-11-15)

Lead Agency:	County of Siskiyou 806 South Main Street Yreka, CA 96097
Project Title:	Kidder Creek Orchard Camp Zone Change (Z-14-01) and Use Permit (UP-11-15)
Project Location:	The Project site is located on 580-acres at the west end of South Kidder Creek Road, approximately 2 miles west of State Hwy 3, south of the community of Greenview in the Scott Valley, Assessor Parcel Numbers (APNs) 025-370-040 and 380; 024-440-140, 150, 310, 320 and 330; 024-450-390, 400 and 590).
Contact Information:	Hailey Lang, Deputy Director of Planning County of Siskiyou Community Development Department 806 South Main Street Yreka, CA 96097 530-841-2100 planning@co.siskiyou.ca.us

The Partial Recirculated Draft Environmental Impact Report includes revisions to Section 3.2 Hazards and Hazardous Materials, Section 3.3 Hydrology and Water Quality, Section 3.4 Noise, and mitigation measures identified in the Executive Summary. These revisions provide additional information pertaining to specific areas of concern.

**Project Description:** The Proposed Project includes a request to expand the use of the site and requires a new use permit (UP-11-15). The Project also includes a request for a zone change (Z-14-01) to rezone approximately 170 acres from Timberland Production District (TPZ) to Rural Residential Agricultural, 40-acre minimum parcel size (R-R-B-40). The expanded use permit would allow an increase of allowable occupancy at the camp from 310 to a total occupancy of 844 (guests, staff, and volunteers), an increase in the physical size of the camp from 333 acres to 580 acres, and the addition of a number of structures and recreation features, including a second pond and ancillary facilities. The project would be developed over a 20-year period.

**Potentially Significant Environmental Effects:** Analysis of the proposed Project determined that there were potentially significant impacts related to air quality, special status species, cultural resources, erosion, flooding, hazards, noise, and wildfires. However, mitigation measures provided in the Initial Study and the Draft EIR reduce these potential impacts to a less than significant level.

As stated in the Initial Study, the site is not listed as a hazardous materials site enumerated under Government Code Section 65962.5.

**Public Review Period:** The 45-day public review period for the Draft Environmental Impact Report will commence on *May 5, 2022, and ends on June 18, 2022*, for any interested and concerned individuals and public agencies to submit written comments on the document. Copies of the Draft EIR are available for review at the Siskiyou County Community Development Department at 806 South Main Street, Yreka, California, and available on-line at: <u>https://www.co.siskiyou.ca.us/community-development/page/kidder-creek-orchard-camp</u>

**Public Meeting:** The County of Siskiyou will consider the certification of the EIR at a future Board of Supervisors meeting on a date to be determined.

# Notice of Availability of the Partial Recirculated Draft Environmental Impact Report for the Kidder Creek Orchard Camp

#### Kidder Creek Orchard Camp Zone Change (Z-14-01) and Use Permit (UP-11-15)

Lead Agency:	County of Siskiyou 806 South Main Street Yreka, CA 96097
Project Title:	Kidder Creek Orchard Camp Zone Change (Z-14-01) and Use Permit (UP-11-15)
Project Location:	The Project site is located on 580-acres at the west end of South Kidder Creek Road, approximately 2 miles west of State Hwy 3, south of the community of Greenview in the Scott Valley, Assessor Parcel Numbers (APNs) 025-370-040 and 380; 024-440-140, 150, 310, 320 and 330; 024-450-390, 400 and 590).
Contact Information:	Hailey Lang, Deputy Director of Planning County of Siskiyou Community Development Department 806 South Main Street Yreka, CA 96097 530-841-2100 planning@co.siskiyou.ca.us

The Partial Recirculated Draft Environmental Impact Report includes revisions to Section 3.4 Noise and mitigation measures identified in the Executive Summary as well as Appendix E, Environmental Noise Assessment Update. These revisions provide additional information pertaining to specific areas of concern.

**Project Description:** The Proposed Project includes a request to expand the use of the site and requires a new use permit (UP-11-15). The Project also includes a request for a zone change (Z-14-01) to rezone approximately 170 acres from Timberland Production District (TPZ) to o Rural Residential Agricultural, 40-acre minimum parcel size (R-R-B-40). The expanded use permit would allow an increase of allowable occupancy at the camp from 310 to a total occupancy of 844 (guests, staff, and volunteers), an increase the physical size of the camp from 333 acres to 580 acres, and the addition of a number of structures and recreation features, including a second pond and ancillary facilities. The project would be developed over a 20-year period.

**Potentially Significant Environmental Effects:** Analysis of the proposed Project determined that there were potentially significant impacts related to air quality, special status species, cultural resources, erosion, flooding, hazards, noise, and wildfires. However, mitigation measures provided in the Initial Study and the Draft EIR reduce these potential impacts to a less than significant level.

As stated in the Initial Study, the site is not listed as hazardous materials site enumerate under Government Code Section 65962.5.

**Public Review Period:** The 45-day public review period for the Draft Environmental Impact Report will commence on *June 23, 2022, and ends on August 8, 2022*, for any interested and concerned individuals and public agencies to submit written comments on the document. Copies of the Draft EIR are available for review at the Siskiyou County Community Development Department at the above address and available on-line at: <u>https://www.co.siskiyou.ca.us/community-development/page/kidder-creek-orchard-camp</u>

**Public Meeting:** The County of Siskiyou will consider the certification of the EIR at a future the Board of Supervisors meeting at a date to be determined.

# **Notice of Public Hearing**

**Notice is Hereby Given** that the Siskiyou County Planning Commission will hold a Public Hearing on **Wednesday, August 17, at 9:00 a.m.**, or as soon thereafter as the matter may be heard, at Yreka High School Gymnasium (Old Gym), 413 Knapp Street, Yreka, California, on the project described below.

The public may attend by Zoom/teleconference. The information necessary to attend by Zoom/teleconference will be set forth on the meeting Agenda posted both online and physically the Friday before the meeting.

# Kidder Creek Orchard Camp Zone Change (Z-14-01) and Use Permit (UP-11-15)

**Project Location and Description:** The Project site is located on 580-acres at the west end of South Kidder Creek Road, approximately 2 miles west of State Hwy 3, south of the community of Greenview in the Scott Valley, Assessor Parcel Numbers (APNs) 025-370-040 and 380; 024-440-140, 150, 310, 320 and 330; 024-450-390, 400 and 590). The Proposed Project includes a request to expand the use of the site and requires a new use permit (UP-11-15). The Project also includes a request for a zone change (Z-14- 01) to rezone approximately 170 acres from Timberland Production District (TPZ) to Rural Residential Agricultural, 40-acre minimum parcel size (R-R-B-40). The expanded use permit would allow an increase of allowable occupancy at the camp from 310 to a total occupancy of 844 (guests, staff, and volunteers), an increase the physical size of the camp from 333 acres to 580 acres, and the addition of a number of structures and recreation features, including a second pond and ancillary facilities. The project would be developed over a 20-year period

An Environmental Impact Report (EIR) has been prepared for this project. "Environmental Impact Report" means a detailed statement setting forth the matters specified in Sections 21100 and 21100.1; provided that information or data which is relevant to such a statement and is a matter of public record or is generally available to the public need not be repeated in its entirety in such statement, but may be specifically cited as the source for conclusions stated therein; and provided further that such information or data shall be briefly described, that its relationship to the environmental impact report shall be indicated, and that the source thereof shall be reasonably available for inspection at a public place or public building (CEQA Guidelines § 21061).

All project documents are on file at the Planning Division of the Siskiyou County Community Development Department, 806 South Main Street, Yreka, California, 96097, and are available for public review. A staff report and all attachments will be available for public review three working days prior to the Planning Commission meeting either at the Planning Division office or online on the Siskiyou County Planning Commission's meeting page: https://www.co.siskiyou.ca.us/planningcommission/page/planning-commission-meeting-53

All items presented to the Planning Commission during a public hearing, including but not limited to, letters, e-mail, petitions, photos, or maps, become a permanent part of the record and must be submitted to the Clerk of the Commission. It is advised that the presenter bring 12 copies of anything presented to the Commission and that the presenter create copies in advance for their own records.

All public records related to an open session item on the Agenda which are not exempt from disclosure pursuant to the California Public Records Act that are distributed to a majority of the legislative body will be available for public inspection at 806 S. Main Street, Yreka, CA 96097, at the time that the public records are distributed or made available to a majority of the members of the legislative body.

Any concerns or issues relating to the application must be raised during the public review period or at the public hearing. Public comments can be submitted via mail or hand delivery to the Planning Division (806 S. Main Street, Yreka, CA 96097) or email to <u>planning@co.siskiyou.ca.us</u>. Please include your name and physical address. Comments must be received by the County by 5:00 p.m. the day before the public hearing. If you challenge either the proposed project or the project's environmental document in court, you may be limited to raising only those issues you or someone else raised at the public hearing described in this notice, or in written correspondence delivered to Planning prior to or at the public hearing.

For more information regarding the proposed project or the public hearing, please contact Hailey Lang at (530) 841-2100 or hlang@co.siskiyou.ca.us.

Hailey Lang, Secretary Siskiyou County Planning Commission

From:	Christine Fear
To:	<u>Planning</u>
Subject:	Kidder Creek Orchard Camp Expansion
Date:	Tuesday, August 9, 2022 8:37:01 PM

8/8/2022 Planning Commission,

We are residents of South Kidder Creek Loop Rd. We are opposing the increase of the Camp due to impact on our Rual Neighborhood. We will be loosing all of our quiet country surroundings and beauty to constant traffic and noise coming from the camp.

We are also concerned with the water use, that this will increase the drain and access to our water wells for our homes. We have never had a problem for the past 19 years but with allowing them the water access and pond access we will be impacted in a negative manner without a doubt.

The amount of people they are asking to have a permit to host is larger than any city population here in Scott Valley! We are a small community and want to keep it this way. The amount of 844 is just not acceptable! We love the quiet contry feel on our property and want to keep it this way.

Thank you, Mr. Michael Fear Mrs. Christine Fear 734 Jaygene Ct Etna, Ca. 96027 530-467-4176 530-598-2490 PS Please respond that our letter was received. Thank you

From:	Bob Wagner
То:	Planning; Janine Rowe; rhaupt@sisqtel.net
Subject:	Kidder Creek Orchard Camp expansion Z-14-01 and UP-11-15
Date:	Thursday, August 11, 2022 4:22:06 PM
Attachments:	KIDDER CREEK ORCHARD CAMP EXPANSION .pdf

Please accept my comments regarding the proposed Kidder Creek Orchard Camp planned proposal.

#### To Siskiyou County Planning Department

#### MY COMMENTS REGARDING KIDDER CREEK ORCHARD CAMP EXPANSION (UP-11-15)

As a homeowner living on South Kidder Loop who will be significantly impacted in many negative ways by the proposed expansion and zone change I want to express my strong opposition to the plan as currently proposed. Additionally as a long time resident of Scott Valley I believe the expansion will have severe negative valley-wide impacts. Even though the camp staff and director have made much appreciated efforts to be a good neighbor, It does not change the fact that this proposed expansion is a bad idea, especially for residents of Scott Valley.

Although the county has received many letters praising the good work done in the past by the camp, none of that is germane to the real issues about the expansion which include non-compliance with Scott Valley Area Plan, numerous unmitigated environmental impacts, a vague and non-specific plan full of potential loop-holes making future enforcement impossible, changing S. Kidder Creek Rd into an unpleasant and hazardous highway, and creating a dangerous and deadly firetrap for all those caught on S. Kidder and Patterson Creek Roads whenever a catastrophic wildfire races through there, as will eventually happen. These are some of the issues and concerns on which to base a decision.

Having lived for many years on French Creek Rd, and watching the extremely disruptive, unpleasant, and hazardous impacts of the JH Ranch's illegal expansion which the county seemed powerless to curtail, I am dumbfounded to think that the county is on the cusp of allowing a JH clone. If this expansion is approved it will set a precedent for others to emulate thus removing more land from the tax base while simultaneously requiring more services. For example, in 2013 JH Ranch received Welfare Exemptions on 387 acres of property, thus removing assessed values of \$9,840,371.00 from the tax roles. This resulted in \$92,843.71 lost income to Siskiyou County.

While this expansion might sound like a great idea to the corporate administrators in Santa Cruz, I fail to comprehend how anyone living in Siskiyou County and seeing the disastrous and ever increasing impacts of global warming up close can view this proposal with enthusiasm. The western US continues to burn every summer from catastrophic wild fires, and with an ever diminishing snow pack adequate water is already unavailable to farmers and ranchers, and large reservoirs may go dry. The unprecedented fire threats and water shortages alone should be enough to make any thoughtful person question the wisdom of this proposed expansion in light of the accelerating impacts of climate change.

In addition, here are some of my other concerns:

SCOTT VALLEY AREA PLAN:

This proposed expansion and zone change is the type of development that the SVAP specifically is designed to prevent. There are numerous references throughout the 44 pages that prohibit this expansion, but I particularly want to call your attention to Policy 42 and Policy 43 that "...shall apply to all lands within the Scott Valley Watershed." Policy 42 states that "It is the policy intent of this plan to channel heavy commercial and industrial land uses into areas that have good, existing access, away from residential areas, and into the existing urbanized areas of Fort Jones, Etna, Callahan, and Greenview." Certainly a commercial activity, industrialized recreation including 844 people, meets the definition of "heavy commercial and industrial."

Policy 43 states that "It is the intent of this plan to channel all high density residential development into the existing urbanized areas of Fort Jones, Etna, Callahan, and Greenview." If this proposed expansion does not meet the definition of heavy commercial and industrial than surely it can be defined as high density residential development since it is proposing entire year occupancy by a greater population than either Etna or Fort Jones. In terms of impact, it matters not whether the population is transient or permanent. The impact is the same, or worse.

#### FIRE SAFETY:

Given the recent catastrophic and explosive wildfires and the high likelihood that this will be the new normal due to climate change, it is incredible that anyone is in favor of 844 people stuck at the end of a dead-end road surrounded by heavy dry fuel and without adequate vehicles on site for an emergency evacuation. Additionally it is unlikely that Cal Fire will approve this proposal unless there is a secondary access road that meets standard requirements. Furthermore the proposed increased camp population creates a dangerous condition for the residents of South Kidder Creek Road, and South Kidder Loop in the event of an emergency evacuation.

#### WATER:

It does not appear that KCOC has deeded water rights from either Kidder Creek or from adjacent groundwater to support the increased demand and need. Additionally because of the size of the population increase the State Water Board will probably demand a public water system for which there are no plans in the current proposal. Furthermore any study to evaluate the impact of the increased usage on the aquifer that will impact the wells and springs of the local residents is highly questionable because the impact of global warming has not been factored in. We are in uncharted territory. Because of the prolonged drought and projected diminishing snowpack an EIR should be required to evaluate the impact this proposed expansion will have on groundwater. I am concerned that the increased heavy demand on the aquifer will negatively impact my well.

#### WASTEWATER:

Both cities of Etna and Fort Jones are required to have wastewater treatment plants. This proposed expansion will create a population greater than either city, and in a flood plain. The proposed septic systems are totally inadequate. I am very concerned that the inadequate sewage and waste disposal systems will contaminate my well.

#### CUMULATIVE IMPACT:

This proposal should not be looked at in isolation, but instead viewed as an addition to the already existing and illegally operating resorts of JH Ranch and Scott River Lodge. The valley wide impact will be huge in terms of traffic and disruption of the rural life style that the Scott Valley Area Plan is designed to protect. The county has shown itself to be totally inept and incompetent at forcing compliance of existing codes and regulations by the JH Ranch, and to a lesser extent by Scott River Lodge. It seems absurd that the county would willingly add another large corporate owned entity emulating JH Ranch. Additionally allowing this kind of expansion sets a precedent for other future non-profit developments that will remove more land from the county's tax base.

As a long time resident of Scott Valley, and recent homeowner on South Kidder Loop I urge you not to approve this proposed expansion and zone change that will have extremely negative consequences for local residents, and the entire Scott Valley.

Signed, Albert Wagner 5415 S Kidder Loop POB 518 Etna, CA 96027

From:	Freda Walker
То:	Janine Rowe; Ray Haupt
Subject:	Re: Kidder Creek Orchard Camp Zone Change (Z1401) and Use Permit (UP1115) - Notice of Availability of the Partial Recirculated Draft Environmental Impact Report
Date:	Thursday, August 11, 2022 3:55:34 PM
Attachments:	Kidder Creek Orchard Camp Z-14-01 and UP-11-15 Aug 2022 Comments Freda Walker.pdf

Please see attached comments. I understand if submitted by today the comments can be included in the staff report. Thank-you, Freda Walker

Freda Walker, South Kidder Loop property owner fredawalkerw@gmail.com 530.598.5767 August 11, 2022

To: Siskiyou County Planning Commissioners and Siskiyou County Community Development Department Staff

From: Freda Walker, Mailing Address: Box 468, Etna CA, 96027 Physical Address: 5425 South Kidder Loop, Etna, CA 96027 Email Address: fredawalkerw@gmail.com

RE: Kidder Creek Orchard Camp Z-14-01 and UP-11-15

I am a property owner on South Kidder Loop located off South Kidder Creek Road and I am opposed to the Mt. Hermon's Kidder Creek Orchard Camp Expansion and Zoning change. I have concerns regarding the application, the Revised EIR.

Issues:

- 1. Scott Valley Area Plan:
  - a. The proposal is in violation of the Scott Valley Area Plan. This plan is the guiding foundation for population growth and development that has and will protect natural resources, water quality and the watershed.
  - b. The SVAP states policies shall apply to all lands within the Scott Valley Watershed and that: "It is the policy intent of this plan to channel heavy commercial and industrial land uses into areas that have good, existing access, away from residential areas, and into the existing urbanized areas of Fort Jones, Etna, Callahan, and Greenview." The operations of Mt Hermon KCOC qualify as heavy commercial land use. Why would the county allow an operation to have more people than the town of Etna or Ft. Jones, the two largest towns in the valley?
- 2. Road and Traffic Issues:
  - a. How can a traffic study suggest that the road can accommodate 1,500-1,800 cars per day? I understand that number includes all those that use the road not just the camp, yet that number is high for the kind of rural road and the curves after the pinch point. Have the conditions been tested for emergency escape, using 1,500-1,800 vehicles? To date I have not seen a test or seen the results of a real field test.
  - b. Has the increased traffic on Highway 3 been determined and has the impact been evaluated.
  - c. Will Kidder Creek Rd be a safe road for those of us who stroll along the road or walk our dogs, ride our bikes or horses on the road? Will wildlife be safe? How do all property owners enjoy rural living with that many cars on the road?
  - d. Where I turn onto Kidder Creek Rd. from South Kidder Loop is a blind spot. I must creep into the road very slowly before I can see if a vehicle is coming from

the west. Although I mentioned it in my first comments in 2019, nothing has changed nor has the condition been improved.

- e. Will the camp be responsible to pay for road maintenance? Or will it be the Siskiyou County taxpayers? How will Mt Hermon, a nonprofit contribute to paying a fair share of county expenses when a nonprofit has certain tax exemptions?
- 3. Water consumption and wastewater:
  - a. 844 persons a day during the summer means more water use, a time when there is less water to be used. Snow pack has become less in the last few years and is predicted to continue due to the changes in climate. What does the ground water study indicate? As the ground water level lowers, there is less water for agriculture and personal property wells. What is the overall impact?
  - b. Will the camps consumption effect water wells in the Kidder Creek area? I understand that a water assessment for the "Revised" EIR indicates there will be no impact on wells below the camp. I wonder how this can be true, when ranchers and farmers, as well as the camp have had water restrictions during this 2022 summer.
  - c. 844 persons a day create lots of waste and wastewater. What will happen, when there is less and less water for all parties including the camp? Who will get water, who will not? What will be the actual impact to water wells downstream? How will this be monitored, who will monitor and at what point would changes need to be made as the area becomes dryer and dryer?
  - d. Has the Water Quality Board completed an assessment of the impact of this expansion? Does the board recommend approval?
  - e. Will the camp be responsible to pay for damages related to water quantity or quality? Or other property owners? Or will it be the Siskiyou County taxpayers? Again, I ask; how will Mt Hermon, a nonprofit contribute to paying a fair share of county expenses when a nonprofit has certain tax exemptions?

KCOC does good work for kids and has increased their support of local kids and community activities. I support this approach, but I do not support the expansion as submitted to the county.

Do not approve the KCOC expansion as it is written. I understand the camp is willing to lower the numbers of total occupancy but that number is not indicated in the currently application, which means the camp has every right and can expand according to the application that states 844 during the summer months.

Thanks for your consideration. Freda Walker



### North Group-Redwood Chapter-Sierra Club Felice Pace, Water Chair

28 Maple Road Klamath, Ca 95548 707-954-6588 unofelice@gmail.com

August 15, 2022

Siskiyou County Planning Commissioners via the Planning Department 806 South Main Street Yreka, CA 96097 530-841-2100 via: planning@co.siskiyou.ca.us

#### SUBJECT: Comment for the Planning Commission Hearing Record on the Kidder Creek Orchard Camp, Proposed Zone Change (Z-14-01) and Proposed Use Permit (UP-11-15)"

Commissioners:

These comments are on behalf of myself as a Scott Valley landowner as well as water chair for the North Group Redwood Chapter Sierra Club.

In my June 9, 2022 comments for myself as a Scott Valley landowner and as water chair for North Group Redwood Chapter Sierra Club, I addressed several issues that are not adequately analyzed and disclosed in the DEIR, including how the proposed project would impact groundwater and nearby drinking water wells. In this letter, however, I focus on only one of those issues, that is:

• Impacts to flows in Kidder Creek and Scott River and the resulting "take" of California ESA listed Coho salmon and California ESA candidate species Chinook salmon.

Because water use is directly related to the number of persons permitted to occupy the camp, any increase in the number of persons permitted to occupy the camp site will result in the additional "take" of Coho and Chinook salmon in Kidder Creek and in Scott River. In other words, from a water, streamflow and salmon/C-ESA perspective there is no water available for any expansion of water use at the KCOC location. That includes both surface water and groundwater because groundwater in that area (and in Scott Valley generally) is closely interconnected with surface flows.

The reason no additional water use is legal is that any substantial increased in surface or groundwater use is certain to increase the number of days when Kidder Creek in the vicinity of the KCOC is dewatered and that will increase the number of Coho and Chinook salmon that are stranded and die each and every year. In that way, increased water use as proposed by Mount Harmon/KCOC directly results in violation of the California and Federal ESA statutes.

If Siskiyou County approves the proposed zone change and use permit, the County will be implicated in the "take" of California and Federal ESA listed species that are culturally and economically

important to several federal tribes as well as to commercial and sport salmon fishermen. . You as citizen commissioners should not put Siskiyou County in a position of social conflict and legal jeopardy by approving the proposed project.

"Take" in violation of the California and Federal ESA statutes would result from both the proposed use of surface water and the proposed uses of groundwater. Water taken from the flow of Kidder Creek is the source proposed to fill and maintain the seven acre lake proposed for the expanded development. That in itself will result in "take" of Coho and Chinook salmon and Steelhead trout by extending the time each year when Kidder Creek is dewatered leaving many fish stranded.

Groundwater is the source proposed for vastly expanding KCOC occupancy and use to 844 persons, including twenty-one hook-ups for large RVs. The expansion is mostly to accommodate adult uses; the youth camp development would not substantially increase. Because groundwater in this area is closely interconnected with Kidder Creek flows, the proposed groundwater use would independently result in the "take" of Coho and Chinook salmon and Steelhead trout.

Adding a water use the size of the cities of Etna or Fort Jones to existing uses of surface and groundwater in the South kidder Creek Community will result in a substantially longer periods each year when Kidder Creek in the vicinity of the KCOC is dewatered. That will increase "take" in violation of the California and Federal ESAs.

Because it will result in the illegal and unauthorized take of ESA and C-ESA listed species, the request for a zone change and use permit should be denied. Instead, given fish and water conditions, the Planning Commission should amend the current Use Permit to require Mount Harmon, KCOC's owners and operators, to develop and submit to the Planning Department a water conservation plan, including regular reporting requirements, which, after public review and any needed revisions, should become a requirement for the current KCOC Use Permit.

Because it would result in unauthorized "take" of Coho and Chinook salmon, as well as Steelhead trout, approval by the Planning Commission of expansion to accommodate adult recreational uses at KCOC will be firmly opposed. Please do not put yourselves and the County at jeopardy by approving a Use Permit that violates the California and Federal ESAs.

Sincerely,

Police Frem

Felice Pace

### MARSHA A. BURCH

ATTORNEY AT LAW

131 South Auburn Street GRASS VALLEY, CA 95945

> Telephone: (530) 272-8411 mburchlaw@gmail.com

August 16, 2022

Via Electronic Mail

Siskiyou County Planning Commission 806 South Main Street Yreka, CA 96097 <u>planning@co.siskiyou.ca.us</u> Hailey Lang, Deputy Director Community Development Department County of Siskiyou 806 South Main Street Yreka, CA 96097 hlang@co.siskiyou.ca.us

Re: Kidder Creek Orchard Camp Zone Change (Z-14-01) and Use Permit (UP-11-15) Draft Environmental Impact Report (SCH#2016092016)

Dear Planning Commissioners and Ms. Lang:

This office represents the Keep Scott Valley Rural ("Association") with respect to the above-referenced Kidder Creek Orchard Camp Zone Change (Z-14-01) and Use Permit (UP-11-15) ("Project") and the Draft Environmental Impact Report ("DEIR"). The Association and others have submitted comments on the DEIR, the first recirculated DEIR, and the second recirculated DEIR, and these comments are meant to supplement, not replace, the comments of the Association, other members of the public, or of other experts or agencies.

After carefully reviewing the DEIR and the procedures being followed by Siskiyou County, we have concluded that it falls short of compliance with the California Environmental Quality Act ("CEQA")").<sup>1</sup> The Planning Commission ("PC") agenda indicates an intent to recommend approval of the Project to the Board of Supervisors, despite the fact that the Final EIR has not been prepared, so the public and the decision makers have not been able to see whether the County has appropriately responded to concerns raised in comments submitted regarding the DEIR. The DEIR has been unorthodoxly coupled with a Mitigated Negative Declaration ("MND") and has resulted in an environmental review that simply fails to meet the requirements of CEQA and is directly inconsistent with a

<sup>&</sup>lt;sup>1</sup> Public Resources Code § 21000 *et seq*.

Siskiyou County Planning Commission Hailey Lang, Deputy Director August 16, 2022 Page 2 of 9

recent Third District Court of Appeals decision. Further, the proposed Statement of Overriding Considerations ("SOC") is not supported by substantial evidence, nor are the proposed Findings. Finally, the Planning Commission does not have authority to consider and recommend Project approval where no Final EIR has been released for review.

In addition to violations of CEQA, the Project is inconsistent with the Siskiyou County General Plan and the Scott Valley Area Plan ("SVAP"), and approval of the Project would completely undermine the core objectives and policies of the SVAP. The Project's inconsistency with the applicable general plans reveals a significant environmental impact, and is also a violation of the State Planning laws.

The remainder of this letter explains how the County's current course of action violates CEQA's procedural requirements and discusses some of the more glaring flaws in the impacts analysis. A full EIR is required for this Project.

## A. It is improper for the Planning Commission to recommend EIR certification and Project approval without a Final EIR

As an initial matter, under the Siskiyou County Code, the Planning Commission has been delegated various powers, none of which include the review and consideration of Conditional Use Permits or CEQA documents. (Siskiyou County Ordinance 10-4.202.5.) According to County Ordinance 10-4.202.5, the Planning Commission shall be responsible for the approval or denial of maps, review and recommendation of involuntary mergers, processing and approval of time extensions and review and recommendations on reversions to acreage. Review and certification of environmental documents and approval of conditional use permits are duties that have not been delegated to the Planning Commission.

Even if the PC has the authority to consider the Project and the EIR and make a recommendation to the Board, the PC does not have a Final EIR to review, and so its recommendation will be based upon incomplete information. How could the PC possibly recommend certification of a CEQA document that the PC has never reviewed?

The proposed Resolution in the agenda packet includes a provision where the PC will "adopt" the Findings contained in Exhibit A-2 (and those Findings are not attached to the document available on the Project website but are included in the packet). The PC does not have the authority to adopt findings regarding the Project. Anything the PC may do with respect to the Project and the EIR will be premature because the Final EIR has not been released by the County. Siskiyou County Planning Commission Hailey Lang, Deputy Director August 16, 2022 Page 3 of 9

### B. The combining of a Mitigated Negative Declaration and Environmental Impact Report violates CEQA

The various versions of the Draft EIR provide a muddled picture of the County's reasoning for preparing an EIR for the Project covering just a few impact areas, while other impact areas were left unanalyzed with the intent to rely upon the unapproved, *draft* MND prepared for the Project in 2016. The Second Partial Recirculated Draft EIR ("SPRDEIR") states that after the MND was released for comment in 2016, the County prepared an EIR. (SPRDEIR, Section ES.1.) This provides an incomplete story. The First Partial Recirculated Draft EIR ("FPRDEIR") makes the same incomplete statement. (FPRDEIR, Section ES.1.)

The original DEIR describes the approach actually taken by the County, stating that the County received 233 comments on the draft Initial Study/MND ("IS/MND"), and the comments raised certain categories of environmental concern. Accordingly, the County determined that "an EIR level of analysis was required for certain impact areas." (DEIR, Section ES.3.) The DEIR provided a list of impact areas that would be included in the EIR, while "[a]ll other impact analysis areas defined in Appendix G of the CEQA Guidelines and analyzed in the 2016 Draft IS/MND will not be included in this EIR. However, all mitigation measures identified in these sections will be included as mitigation in this EIR and in the Mitigation Monitoring and Reporting Program (MMRP)." (*Id.*)

This approach leaves a number of impact areas out of the EIR, meanwhile including mitigation measures for potentially significant impacts identified in the IS/MND and cobbling it all together into one MMRP. This approach is not only confusing and misleading to the public and decision makers, but it violates the fundamental requirements of CEQA. The Third District Court of Appeals recently reiterated what is required in *Farmland Protection Alliance v. County of Yolo* (2021) 71 Cal.App.5th 300.

The Court of Appeal held that neither CEQA nor its interpretive case law authorize a "limited EIR" at the "third tier" of the CEQA review process, nor do they provide any authority for "splitting the analysis of a project's environmental impacts across two types of environmental review documents," such as the MND and the "limited EIR" ordered by the trial court in that case. Rather, once substantial evidence is presented that a project might have a significant environmental impact in *any* area, a negative declaration is inappropriate and CEQA requires the lead agency to prepare an EIR – in the Court's parlance, a "full EIR" – for the proposed project.

The Court relied in significant part on CEQA's "three-tiered" process for lead agencies as confirming its conclusion. That process is: (1) conduct preliminary review to determine whether a "project" subject to CEQA exists, and if so whether it is exempt (statutorily or categorically); (2) conduct an initial Siskiyou County Planning Commission Hailey Lang, Deputy Director August 16, 2022 Page 4 of 9

study to identify potential impacts, and to inform the choice between a negative declaration ("ND") (or MND) and an EIR, and then prepare an ND if there is no substantial evidence of a potential significant effect (or an MND if project plans are revised to eliminate any such potential effect with certainty); and (3) if it is determined that the project may have a significant environmental effect, prepare a full EIR, which requirement has been described as "the heart of CEQA." (Citing *Save Our Big Trees v. City of Santa Cruz* (2015) 241 Cal.App.4th 694, 704-705; *Laurel Heights Improvement Assn. v. Regents of University of California* (1993) 6 Cal.4th 1112, 1123.)

The Court observed that it found nothing in CEQA or the case law interpreting it "suggesting a project's impact analysis may be divided across the second and third tiers of environmental review such that some impacts are analyzed in a mitigated negative declaration and others are analyzed in an environmental impact report." Rather, the Court held, "if *any* aspect of the project triggers preparation of an environmental impact report, a full environmental impact report must be prepared in accordance with the definition of [an EIR in Public Resources Code] section 21061." (Citing *San Bernardino Valley Audubon Society v. Metropolitan Water Dist.* (1999) 71 Cal.App.4th 382, 402 & fn. 11; *Muzzy Ranch Co. v. Solano County Airport Land Use Com.* (2007) 41 Cal.4th 372, 381.) In other words, under CEQA's "three-tiered" process, the choice between adopting a negative declaration (of some type) and preparing an EIR is a binary decision. Per the Court, "the second and third tiers of environmental review under the Act are mutually exclusive[.]"

Accordingly, the County's approach in relegating some impact areas to an unapproved draft MND while preparing a series of confusing partial EIRs violates CEQA. A full EIR is required for the Project.

Even if the combined document approach was legal, the MND for the Project is so woefully inadequate (and was never approved), that it would not withstand judicial scrutiny. For example, the MND's review of greenhouse gas emissions is approximately a half page long and provides none of the analyses required by CEQA. (IS/MND, p. 4.0-28.)

In 2018, California adopted comprehensive amendments to the CEQA Guidelines, which include a suite of provisions aimed at improving the analysis of greenhouse gas ("GHG") emissions and climate change impacts in state environmental reviews. These provisions touch on both climate change mitigation and adaptation, providing more detailed guidance on topics such as assessing the significance of GHG emissions, analyzing energy impacts and efficiency, estimating vehicle emissions, and evaluating environmental risks in light of a changing and uncertain baseline. These amendments flesh out many of the provisions on climate change and energy that were first added to the CEQA Guidelines in 2010.

Siskiyou County Planning Commission Hailey Lang, Deputy Director August 16, 2022 Page 5 of 9

The draft MND for the Project failed to make any attempt to quantify the GHG emissions and made conclusions regarding the Project's impacts on statewide totals. (IS/MND, p. 4.0-28.) The new Guidelines updated factors for evaluating the significance of GHG impacts to clarify that the focus should be on the project's total contribution to climate change rather than how the emissions compare to statewide or global totals. (Guidelines § 15064.4(2)(b).)

The revised guidelines clarify that the lead agency has discretion to select a model or methodology that it considers most appropriate for estimating GHG emissions, but that it must "support its selection of a model or methodology with substantial evidence" and "explain the limitations of the particular model or methodology selected for use." (Guidelines § 15064.4(c).) No model or methodology was selected for the analysis in the draft MND, and it contains only unsupported conclusions.

Not only is the multiple document approach a violation of CEQA, the underlying analysis in the unapproved draft MND fails to meet the requirements of CEQA. A full EIR is required for the Project.

## C. The proposed Findings and Statement of Overriding Considerations are deficient

#### 1. The draft CEQA Findings do not comply with CEQA

The draft Findings for the Project (Exhibits A-1 and A-2) contain a conclusion that the Project will have no significant and unavoidable impacts, which is incorrect, but the real issue with the draft Findings is that the required CEQA Findings are not included.

The Findings do contain discussion of General Plan Consistency, but those proposed Findings fail to include sufficient factual support, nor do they reveal the analytical route taken by the agency to reach its conclusions. For example, the Project is clearly inconsistent with the SVAP, a fact that has been pointed out in a plethora of comments submitted to the County. In the draft Findings, however, the conclusions are bare, with no factual support or analysis at all. (See Exhibit A-2, p. 6.) The Findings make no attempt to explain how a year-round commercial conference center covering 580 acres and proposing 844 annual visitors is "small-scale" and compatible with the surrounding land uses.

Most of the necessary CEQA findings are missing from the draft Findings. The Findings do not certify the EIR. (Guideline § 15090.) No findings are included for potentially significant impacts that can be mitigated. (Guidelines § 15091(a)(1); and *Sacramento Old City Assn. v. City Council* (1991) 229 Cal. App. 3d 1011, 1034.) No findings are included for significant and unavoidable impacts, and there are no findings proposed to support the conclusion that mitigation of the traffic noise impacts is infeasible. (Guidelines § 15091(a)(3).)

Siskiyou County Planning Commission Hailey Lang, Deputy Director August 16, 2022 Page 6 of 9

Finally, no findings are proposed for rejection of alternatives. (*Id.*) The Findings are inadequate under CEQA and applicable California case law.

# 2. The proposed Statement of Overriding Considerations contains a bare conclusion with no evidentiary support

The proposed Statement of Overriding Considerations ("SOC") is also deficient. The SOC discusses the significant and unavoidable noise impacts, then reviews the Project Objectives (all specific to the Project site and the applicant) and makes a generic conclusion in one sentence that the Project benefits outweigh the adverse effect. This bare conclusion fails to come close to what is required.

Overriding considerations contrast with mitigation and feasibility findings. They are "larger, more general reasons for approving the project, such as the need to create new jobs, provide housing, generate taxes, and the like." (*Concerned Citizens of South Central L.A. v. Los Angeles Unified School Dist.* (1994) 24 Cal.App.4th 826, 847.) This does not mean, however, that an agency's unsupported claim that the project will confer general benefits is sufficient. The asserted overriding considerations must be supported by substantial evidence in the final EIR or somewhere in the record. (*Sierra Club v. Contra Costa County* (1992) 10 Cal.App.4th 1212, 1223; Guidelines § 15093(b); and *Woodward Park Homeowners Assn., Inc. v. City of Fresno* (2007) 150 Cal. App. 4th 683, 717 *as modified on denial of reh'g* (May 11, 2007).) The proposed SOC contains just the type of "unsupported" claims California courts have rejected.

## D. The Alternatives Analysis in the Draft EIR is improperly constrained by narrowly drawn Project Objectives

The Project Objectives in the Draft EIR are specific to the Project site and to the applicant. The objectives are to expand the applicant's ministry, enhance the applicant's property with visual benefits and water features, improve the applicant's existing operations by separating vehicle and pedestrian traffic, and create a flexible construction plan for the benefit of the applicant.

The alternatives considered included the No Project alternative, which the Draft EIR found would not meet any of the Project Objectives. Alternative 2 was the No Pond alternative, which would obviously not meet the site-specific objective of enhancing water features across the applicant's property. Finally, the Reduced Project Development Alternative was reviewed, with the conclusion that it is the environmentally superior alternative. There is nothing in the record indicating what the County's analysis is of the alternatives, and what the proposed findings would be. Presumably the proposed Resolution intends to recommend approval of the proposed Project and not one of the alternatives, but the record contains no analysis or conclusions supported by evidence in this regard.

Siskiyou County Planning Commission Hailey Lang, Deputy Director August 16, 2022 Page 7 of 9

This is not the first time the County has developed a set of Project Objectives that result in the proposed Project being a foregone conclusion. (*We Advocate Through Env't Review v. County. of Siskiyou* (2022) 78 Cal. App. 5th 683, 692.) The Project Objectives may not be a description of the proposed Project. There are not even proposed findings to support a conclusion that any of the other alternatives are infeasible. "The purpose of an EIR is not to identify alleged alternatives that meet a few if any of the project's objectives so that these alleged alternatives may be readily eliminated." (*Watsonville Pilots Assn. v. City of Watsonville* (2010) 183 Cal.App.4<sup>th</sup> 1059, 1089.) The question is not whether a mitigation measure or alternative is *acceptable* to the applicant, but whether or not it is truly infeasible. (See *Uphold Our Heritage v. Town of Woodside* (2007) 147 Cal.App.4<sup>th</sup> 587, 597-598.) The way that the "objectives" of the Project are described in the Draft EIR gives the applicant veto power over every mitigation measure and alternative proposed. This approach violates CEQA.

#### E. The Impacts Analysis in the Draft EIR is insufficient

As noted above, reliance on a draft, unapproved MND for a portion of the impacts analysis for the Project is illegal, and a full EIR is required. Additionally, the impact analysis for the select areas of impact included in the Draft EIR are largely inadequate.

For example, the noise analysis falls short of compliance with CEQA in many respects, and these deficiencies are described in detail by the comment letter submitted by Dale La Forest & Associates on August 8, 2022. One of the more egregious aspects of the noise analysis is the County's position that it does not regulate construction noise so there is no threshold for construction noise, and therefore the impact is insignificant. The County may not be interested in construction noise, but under CEQA noise is an impact that must be analyzed and mitigated.

Many comments have been submitted regarding the Project's inconsistency with the SVAP, the lack of adequate water rights for operation of the new pond, tremendous noise and traffic impacts, impacts to wildlife (particularly fish populations and deer wintering areas), light and glare, and unacknowledged cumulative impacts. There is presently no way for the public or the Planning Commissioners to know whether these comments have been adequately responded to, because the Final EIR has not been prepared.

The improper "partial" EIR fails as an environmental review of the Project, and the procedure being followed by the County is inconsistent with the delegation of authority to the PC, and inconsistent with the disclosure and procedural requirements of CEQA. Siskiyou County Planning Commission Hailey Lang, Deputy Director August 16, 2022 Page 8 of 9

## F. The Project is inconsistent with the General Plan and the Scott Valley Area Plan

The question of consistency between the Project and the applicable land use plans and ordinances is considered for two reasons during environmental review. First, under CEQA, a conflict between a plan or ordinance and the Project is a significant impact that must be disclosed and analyzed in the EIR. (*Pocket Protectors v. City of Sacramento* (2005) 124 Cal.App.4th 903, 929-36.) The environmental document's conclusions regarding these impacts, like those for any other impact, must be supported by substantial evidence.

Second, under the State Planning and Zoning Law, the Project may not be approved in the face of such inconsistencies. The Project requires approval of a use permit. State law clearly requires these approvals to be consistent with the County's General Plan and the SVAP. "The propriety of virtually any local decision affecting land use and development depends upon consistency with the applicable general plan and its elements." (*Citizens of Goleta Valley v. Board of Supervisors* (1990) 52 Cal.3d 553, 570.) Specifically, State law bars the grant of a use permit for an activity that would be inconsistent with a general plan. (*Neighborhood Action Group v. County of Calaveras* (1984) 156 Cal.App.3d 1176, 1184.) As discussed in many comments submitted to the County to date, and below, the proposed Project is clearly inconsistent with the SVAP. Thus, the County cannot legally grant the use permit for this Project.

It is an abuse of discretion to approve a project that "frustrate[s] the General Plan's goals and policies." (*Napa Citizens for Honest Gov. v. Napa County* (2001) 91 Cal.App.4th 342, 379.) The project need not present an "outright conflict" with a general plan provision to be considered inconsistent; the determining question is instead whether the project "is compatible with and will not frustrate the General Plan's goals and policies." (*Id.*) Here, the proposed Project does more than just frustrate the SVAP's goals. It is directly inconsistent with numerous provisions in the SVAP.

The proposed Project intends to turn a seasonal summer camp into a massive, year-round, commercial conference center for children and adults, accommodating intensive uses and density that will generate light/glare, noise, and traffic going well beyond any typical "recreational" use. And yet, the proposed Findings make the simple statement that it is agricultural, recreational, and open space use, so it is compatible with the SVAP. Period. No analysis, no rationale, just a conclusion.

The Project is inconsistent with many of the Policies in the SVAP, including Policy-31 stating: "Only agricultural, residential, open spaces, and small-scale commercial, industrial, recreation uses, and public or quasi-public uses may be permitted." Also, Policy-32 stating: Residential, small-scale commercial, industrial, recreational uses, and public or quasi-public uses may

Siskiyou County Planning Commission Hailey Lang, Deputy Director August 16, 2022 Page 9 of 9

only be permitted when they are clearly compatible with the surrounding and planned uses of the land." The Draft EIR has identified noise impacts to residents, including significant impacts the County says cannot be mitigated, and yet there is an apparent willingness on the part of the County to consider approval of this proposed Project that has been acknowledged during environmental review as *clearly incompatible* with the surrounding uses.

"The consistency doctrine [is] the linchpin of California's land use and development laws; it is the principle which infuses the concept of planned growth with the force of law." (*Families Unafraid to Uphold Rural El Dorado County v. Board of Supervisors* (1998) 62 Cal.App.4<sup>th</sup> 1332, 1336.) The Project is inconsistent with the Siskiyou County General Plan and the Scott Valley Area Plan and approval would violate the State Planning and Zoning Law.

#### D. Conclusion

The Draft EIR should not be considered by the Planning Commission in the context of the staff recommendation that Project approval and certification of the EIR be recommended to the Board of Supervisors. The Final EIR has not even been completed.

Further, a full EIR must be prepared for the Project as required by CEQA and recently confirmed by the Third District Court of Appeal. The combined approach of a draft MND and a partial EIR violates CEQA. For these reasons, we believe the proposal should be denied, pending appropriate environmental review and a revised Project and EIR.

Sincerely,

Mart aBut

Marsha A. Burch Attorney

cc: Keep Scott Valley Rural

From:	Annie Marsh
То:	Planning; Hailey Lang; Janine Rowe; Rick Dean; William Carroll
Subject:	Kidder Creek Orchard Camp Zone Change (Z-14-01) And Use Permit (UP-11-15) Environmental Impact Report
Date:	Tuesday, August 16, 2022 1:40:00 PM
Attachments:	Anne Marsh Comment Letter KCOC - August 2022.docx

Attached and copied below for security purposes is my comment letter on the above referenced subject.

Anne Marsh 4628 Pine Cone Drive Etna, CA 96027 530.598.2131 annie marsh@hotmail.com

August 16, 2022

Community Development Department - Planning Division 608 S. Main Street Yreka, CA 96097

VIA EMAIL – <u>planning@co.siskiyou.ca.us</u>

RE: Kidder Creek Orchard Camp Zone Change (Z-14-01) And Use Permit (UP-11-15) Environmental Impact Report

Dear Honorable Planning Commissioners:

Thank you for accepting my comments on the above the referenced Environmental Impact Report. I am writing this comment letter not only as a private individual, but also as a member of the unincorporated group Keep Scott Valley Rural (KSVR).

The Kidder Creek Orchard Camp Zone Change (Z-14-01) and Use Permit (UP-11-15) (Project) Environmental Impact Report (PR-DEIR) is flawed and inadequate for the reasons stated below and for the reasons previously stated in my comment letters on this dated October 4, 2016, September 20, 2019, June 20, 2022 and August 8, 2022 which are incorporated by reference. The project should be denied.

Acceptance of public comments at a Public Hearing prior to the Final Environmental Impact Report (FEIR) being released is inappropriate, if not out of compliance with the California Environmental Quality Act (CEQA). Members of the Public that have previously commented have no idea what the responses to their comments are. The comment period for this Public Hearing must remain open until the Public has had the opportunity to review the FEIR, know the responder's comments, and had an opportunity to respond to those comments.

The staff report for the above referenced project states that the property owner is Mount Hermon Association, Incorporated. The Siskiyou County Assessor's Offices states that the ownership is still in the name of Kidder Creek Orchard Camps, Incorporated on County records. This is an error and it should be corrected and the Staff Report and the Public Hearing Notice should be recirculated if this information has been published elsewhere.

There is some confusion about the current allowed occupancy of the camp under the last use permit issued for Kidder Creek Orchard Camp. The use permit clearly states 165 campers and students yet the DEIR started using a fictitious figure of 310 because it included volunteers. Public Agency commenters have variously used the two differing figures. This is clearly illegal and should be corrected. The DEIR and the two subsequent partial recirculations, as well as the Public Hearing Notice and Agenda, should be recirculated.

The staff report states that the proposed expansion is expected to occur over 20 years. However there is no condition stating when this expansion can occur nor does it put any limitation on the expansion. Therefore, all the expansion included in the project's use permit would be allowable at the time of approval. This should be clarified so that the public can know when the project expansion is going to occur.

Kidder Creek Orchard Camp cannot be deemed to be an "Organized Camp" which makes it compatible with adjacent land uses and in compliance with the Scott Valley Area Plan (SVAP) if additional activities beyond camp activities are allowed. The Project Description states that the following will be allowed: Private events – Weddings, birthdays, baptisms, church events, group & family events and Public events – i.e. Concerts, auctions, picnics, special church services, community groups, horse clinics and demonstrations, training events and similar events. Allowance of such events relegates a portion of the project to the description of a Commercial Event Center which could include conferences and other meetings of groups larger than the allowed occupancy of 844 for campers, staff and volunteers. These private and special events must be removed from approval or the project is out of compliance with the SVAP and cannot be considered to be merely an "Organized Camp." There can be no approval of this project until this issue is resolved by removal of the special events.

Mitigation Measure 8.1 only takes effect prior to the initiation of construction of the inhabitable structures. However, the emergency access road should be developed now. The McKinney fire which we've recently experienced could have caused an evacuation of the camp and the Shackleford fire could have wiped the camp out completely if it had not been controlled. The public knows that this second access road has not been developed because an employee of the camp who was handing out camp literature told one of the members of public that the second access road had not been developed. This is nearly criminal as the camp is not protecting the paying campers by developing the second access road even prior to approval of an expanded project. This second access road should be a priority before any approval of this project is made.

### **CONCLUSION**

The Project should be rejected. If it is not rejected in its entirety, then the occupancy numbers should be reduced, the pond/lake removed from the project, and all "Special Events" removed from the project.

Please inform me of any future opportunities to comment on the Final EIR or any other Kidder Creek Orchard Camp project.

Thank you for accepting my comments.

Sincerely.

Anne Marsh

Anne Marsh

#### "Water is for fighting. Whisky is for drinking" Mark Twain

#### Planning Commission:

Few people would criticize the small, locally led Kidder Creek Orchard Camp over the past four decades. Many of our children and grandchildren attended the camp to their benefit. However, the Kidder Creek Camp that we once knew is now owned by Mount Hermon, which was originally established in Santa Cruz, California. This debate is not about the past, it is about Mount Hermon's desire to increase the business of the Kidder Creek Orchard Camp (Mount Hermon/KCOC) by nearly 80% in the coming decades. We owe it to ourselves and the future generations to stop this type of corporate takeover.

Our fight is about our water, the most crucial of all of the Scott Valley natural resources. We don't think Mount Hermon/KCOC is being forthright about their need for Scott Valley water, both surface water and groundwater and therefore, we would like to outline the facts for you.

On September 21, 2022, a monumental decision that could result in one of the most significant impacts to the Scott Valley in decades will go before the Siskiyou County Planning Department. The Commission, made up of five Siskiyou County residents, will make their vote on the expansion from Mount Hermon/KCOC's application to increase their current use of 165 guests to 844 guests, staff and volunteers and expanding the footprint from 330 acres to 580 acres which, would along with a host of other expansions, includes more recreational areas and a new 7-acre pond. KCOC also plans to expand their season of operation from summer to year-round.

For years, the Scott Valley has experienced debate about the use of water and the impacts to the Scott River and the fisheries that rely on it. In particular, the agricultural community has received significant pressure to reduce the use of water in order to help protect fish. With the continued drought conditions, the pressure has been steadily increasing and most recently resulted in a requirement to stop irrigation use (regulatory curtailment) of much of the water in the Scott Valley.

Regardless of these local concerns, Mt Hermon/KCOC continues to push for a massive expansion, which would result in a substantial increase in use of Scott Valley's water. Before we dive into Mount Hermon/KCOC's request for their considerable water use increase, we need to understand Mount Hermon/KCOC's current use. This will help us understand the integrity of their words as represented in their application to significantly increase their business enterprise.

The Mount Hermon/KCOC water rights are associated with 37 acres. The irrigation ditch supplying the water was once known as R. Jones, and has the identified purposes of "*domestic, stock watering, power purposes and for irrigation*". Barker Ditch, as the ditch is now known, has the rights to divert a total of 23 cubic feet per second (cfs), consisting of a 1st priority (highest priority) of 17 cfs and a surplus right (to be used only when all other water rights can be supplied with water) of 6 cfs. The ditch has several users, including Mount Hermon/KCOC, and can be applied to a total 1615 acres. The use of the water, which is diverted from Kidder Creek, is to be managed as defined by the Scott River Decree (see below).

#### 55. Barker Ditch

The total allotment of 23.00 cfs to the Barker Ditch (Diversion 445) set forth in Schedule B25 may be used for domestic, stockwatering, and power purposes and for irrigation of the acreages shown after the name of each person listed below:

Name	Irrigated Acreage	
Jones, R.	37 🔶	
Schluter	120	
Walker, V.	280	
Taylor	445	
Johnson, J.	252	•
Johnson, L.	6	
Hanna, M.	135	
Young, L.	155	
Young, G.	175	
TOTAL	1.615 Acres	5 A
TUTAL	1,615 Acres	

In the Mount Hermon/KCOC application for expansion, they state that they intend to fill the proposed 7-acre new recreation pond with water from the Braker Ditch. To legitimize this plan, Mount Hermon/KCOC's attorney, Allan B. Lilly, tries to make the argument that there is a *"regulatory storage"* right. The decree states *"Regulatory Storage is the collection of a direct diversion allotment in a reservoir in which water is held in storage for purposes of creating a convenient head for irrigation or other beneficial uses allowed herein, for less than 30 days before being withdrawn." In other words, even if they do have a right to store water (which is debatable per the provisions of the Scott Valley Decree), they can't hold that water for more than 30 days. If the ditch goes dry at the first of July, water can't be stored for the remaining Mount Hermon/KCOC season of August and September.* 

Mount Hermon/KCOC claims "Consistent with our water rights in the Scott River Decree, the camp will utilize water from the Barker Ditch during surplus times of the year to fill the pond." Mount Hermon/KCOC fails to disclose that surplus rights are generally suspended in most years because they are considered junior or inferior to other rights within the decree during critically dry times of the year. As an example, surplus rights have been suspended in 2014, 2015, 2016, 2020, 2021 and 2022 and therefore when Mount Hermon/KCOC's describes "all outside water use is accomplished by surface water from the Barker Ditch " this is actually not achievable. In fact, the 2021 Barker Ditch's report to the State Water Board says they divert virtually no water for much of June and all of July, August and September. They are most likely experiencing the same conditions this year. See the report filed by a Barker Ditch water user below for 2021.

#### SUPPLEMENTAL STATEMENT OF WATER DIVERSION AND USE FOR REPORTING PERIOD

	Ρ	Statem	r: JENNER CATTLE ent Number: S028082 Submitted: 03/29/2022	2	с	
Water is us	sed under		Pre-1914 Claim Court Decree No. s	siskiyo	ou county	
Year divers	sion commenced		1897			
		F	Purpose of Use			
Irrigation						
			rrigated Crops			
	Multiple Crops		rrigated (Acres)		Primary Irrigation Metho	d
Pasture	No	1615		Surfa	ace (example: flood)	
Are you us	ing any water diverted		tial Use Categories	of can	nabis?	No
Are you us	ing any water diverted	under this rig	th for the cultivation of Water Diverted and	Used		No
Are you us Month	ing any water diverted Amount directly (Acre-Fe	under this rig Amount of / diverted	the cultivation of	Used l or		
	Amount directly	under this rig Amount of / diverted	Water Diverted and Amount diverted collected to store	Used l or	Amount beneficially ι	
Month	Amount directly (Acre-Fe	under this rig Amount of / diverted	Water Diverted and Amount diverted collected to stors (Acre-Feet)	Used l or	Amount beneficially ι (Acre-Feet)	
Month	Amount directly (Acre-Fe	under this rig Amount of / diverted	Water Diverted and Amount diverted collected to stor (Acre-Feet)	Used l or	Amount beneficially u (Acre-Feet) 0	
<b>Month</b> January February	Amount directly (Acre-Fe 0 0	under this rig Amount of / diverted	Water Diverted and Amount diverted collected to stor (Acre-Feet) 0	Used l or	Amount beneficially u (Acre-Feet) 0	
<b>Month</b> January February March	Amount directly (Acre-Fe 0 0 714.84	under this rig Amount of / diverted	Water Diverted and Amount diverted collected to stora (Acre-Feet) 0 0	Used l or	Amount beneficially u (Acre-Feet) 0 0 714.84	
Month January February March April	Amount directly (Acre-Fe 0 0 714.84 896.13	under this rig Amount of / diverted	Water Diverted and Amount diverted collected to stor (Acre-Feet) 0 0 0	Used l or	Amount beneficially u (Acre-Feet) 0 0 714.84 896.13	
Month January February March April May	Amount directly (Acre-Fe 0 0 714.84 896.13 1085.44	under this rig Amount of / diverted	Water Diverted and Amount diverted collected to stor (Acre-Feet) 0 0 0 0 0	Used l or	Amount beneficially u (Acre-Feet) 0 0 714.84 896.13 1085.44	
Month January February March April May June	Amount directly (Acre-Fe 0 0 714.84 896.13 1085.44 289.85	under this rig Amount of / diverted	Water Diverted and Amount diverted collected to stor (Acre-Feet) 0 0 0 0 0 0 0	Used l or	Amount beneficially u (Acre-Feet) 0 0 714.84 896.13 1085.44 289.85	

Furthermore, on July 14, 2022 all use of water in the Scott Valley fell under a curtailment set by the California State Water Resource Control Board. So while most of the Scott Valley have either turned off the water entirely or committed to reducing their water use by 30%, it appears that not only has Mount Hermon/KCOC not reduced their water in 2022 (see photos below of well-watered lawns as of August 28th and a full pond on July 29th), they make no concessions or disclosures on how they have or will bridge their water needs in dry years.

January and February is still Freezing. March, April, May are correct. June 16th and after, the

0

flows were so low (below 1 cfs) the instruments would not read the flow.

2986.26

Total

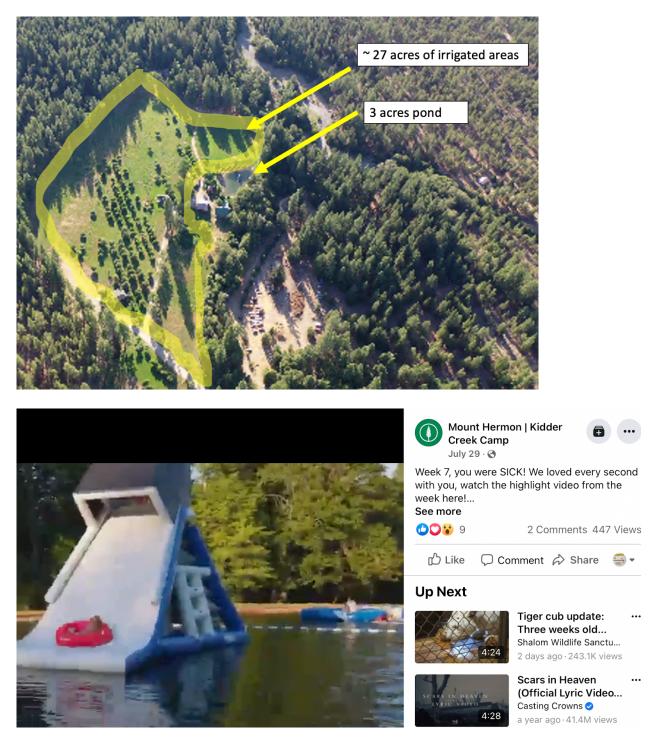
Type of

Diversion

Comments

2986.26

**Direct Diversion Only** 



The fact that they didn't seem to adhere to the curtailments in 2022 and given there is no acknowledgment about curtailments or critically dry years and with no contingency plan on how they would address deficiencies, we can assume they have been and will continue to switch to groundwater when needed, something not disclosed in their application.

This leads us to examine what we believe is an inaccurate claim made by Mount Hermon/KCOC about their future water needs. In Mount Hermon/KCOC's own words, they measure their future groundwater use against the Scott Valley agricultural community stating "*At 844 occupants our maximum daily use would be 38,000 gallons. In perspective, someone irrigating 100 acres of* 

land in the valley would use approximately 812,000 gallons per day during their growing season. Our use is a small percentage of the overall use in the Valley."

Besides trying to justify their water needs against what they appear to suggest as more extreme water use, they seem to underestimate their groundwater requirements. In their own words, "When looking at the impact of a domestic well on the groundwater supply, it is important to understand how the domestic use is different from other water uses from the aquifer. For the KCOC, the per capita water use is about 45 gpd. This is mostly because all outside water use is accomplished by surface water from the Barker Ditch."

We must ask ourselves and the Siskiyou County Planning Commission, when Kidder Creek fails to provide enough flow to divert the water necessary to irrigate their lawns, pastures, orchards and keep their 7 acre pond full, which was documented in 2021, where will the water come from?

To give some perspective to Mount Hermon/KCOC's claim that their groundwater use would only be 38,000 gallons per day, we looked at our two towns and found they represents their use is going to be approximately 90% less than either the Town of Fort Jones or the City of Etna, both with populations less than Mount Hermon/KCOC's projected camp population. Recognizing there are other water uses within the towns such as schools and restaurants, we do feel there are a lot of similarities that we can use to provide some insight. Mount Hermon/KCOC's groundwater estimates fail to consider groundwater most likely will be used to supplement the outdoor water, including the new 7-acre pond, the evaporation which is not insignificant, even by their own reports, and the additional outdoor recreational areas.

	Population	July (gallons)	August (gallons)	September (gallons)	Average (gallons)
KCOC (Proposed)	844	1,140,000	1,140,000	1,140,000	1,140,000
Town of Fort Jones (2018)	578	11,160,000	10,292,000	9,540,000	10,330,667
City of Etna (2021)	755	14,180,000	11,930,000	6,750,000	10,953,333

On November 13, 1980, the Siskiyou County Board of Supervisors approved the Scott Valley Area Plan that was developed by a group of Scott Valley community members based on *"concerns about growth in the Scott Valley Watershed"* and *"citizens became concerned that their quality of life and natural resources were being depleted."* That historic document has done an outstanding job of preserving the rural nature and agricultural economy of our Scott Valley community. We believe that the Mount Hermon/KCOC expansion would have serious negative effects on the vital natural resource of water and therefore we must ask our current Siskiyou County Planning Commission to vote no on Mount Hermon/KCOC application and to maintain the integrity of the Scott Valley Area Plan and help preserve the Scott Valley water resources now and for generations to come.

Sincerely,

Dee Jones	
711 So, Kidder Creek Rd., 0	Greenview

Melinda Perlman 1109 Kidder Creek Rd., Greenview Dear Barker Ditch Water Users,

As you are probably aware, Mount Hermon, who now controls Kidder Creek Orchard Camp (Mount Hermon/KCOC) is at the final steps of being allowed to increase their business by nearly 80%. This would include expanding the footprint of the camp from 330 acres to 580 acres, adding a 7-acre pond, additional recreational outdoor areas and expanding to year around operation. Their entire application is predicated on the ability to provide water in a way that does not adversely impact Scott Valley. They have provided no evidence that this is the case and in fact, we believe they are misrepresenting certain aspects about access to surface water, in particular the water available in Barker Ditch and therefore they have underestimated the need to use groundwater.

Although we feel strongly that this substantial expansion defies the intent of the Scott Valley Area Plan, a plan that has helped ensure our Valley's ability to stay rural and with an agriculturally based economy for the past 40 years, we are concerned that the Siskiyou County Planning Commission will vote to approve it at their next meeting set for September 21, 2022.

Given the fact that Mount Hermon/KCOC seems to be exploiting an unclear relationship between the Scott River Decree and the newly established Scott Valley Groundwater Sustainability Act, we believe the "agreement" with Mount Hermon/KCOC mentioned in the KCOC expansion application places both the Scott Valley Area Plan and the Scott River Decree at risk for future litigation.

On numerous occasions within their application they claim that "all outdoor watering" will be supplied by the Barker Ditch for the months of June, July, August, and September. However, by your own reporting to the State Water Resource Control Board, we know this is not true because there is simply no water in the ditch in critically dry years (e.g., *SUPPLEMENTAL STATEMENT OF WATER DIVERSION AND USE FOR REPORTING PERIOD for 2021* filled out by Doug Jenner on March 29, 2022). Are you willing to validate that they are getting enough water in the months of July, August and September for both their current and future uses as described in their expansion application?

Furthermore, it is unclear in Mount Hermon/KCOC's application the exact nature of what your "agreement" with them consists of. Given all the pressures to reduce agricultural water use, we are wondering where the water from the Barker Ditch and/or groundwater will come from to support Mount Hermon/KCOC's increased use? Are you committing to reduce the use of the other ditch water right holders or nearby groundwater users to compensate for Mount Hermon/KCOC's increased use?

As the pressures increase on Scott Valley, in particular on the agricultural community to reduce its water use to help balance the idea of "farms and fish" we feel strongly that your "agreement" could be weaponized and seen as the nexus to bring additional legal pressure to the Scott Valley, placing two of our foundational and guiding documents in peril. As you know, outside entities are looking for the opportunity to bring the Scott River Decree into question, hoping to litigate the rights set forth within a court of law. Is the "agreement" that you have made with Mount Hermon/KCOC really worth the risk of reopening the Scott River Decree and placing the entire Valley's water future in the hands of a court case?

These are not insignificant issues and you as a water right holder on Barker Ditch should have to answer these types of questions if you are willing to grant authorization on the use of Scott

Valley water that is not consistent with the Scott River Decree. More importantly if the decreed right, the paper right set by the Scott River Decree, is being used to deceive the Siskiyou Planning Commission and/or the Siskiyou Board of Supervisors into achieving a business expansion that violates laws that currently governs our Valley, will you hold some of the legal burden?

Simply stated, there is absolutely no way that increasing their business by 80% will have a zero net change to the Scott Valley water balance, regardless if they take it from surface or groundwater sources. In the end, you have the ultimate control over the water within the Barker Ditch and you, more than anyone, understand the surface water available from Kidder Creek, particularly in dry years. As a result, you hold more influence on this situation than anyone else in Scott Valley and therefore you bear more responsibility to do what is right for our community. Please reconsider the "agreement" made with Mount Hermon/KCOC and adhere to the Scott River Decree and support the intent of the Scott Valley Area Plan.

Sincerely,

Keep Scott Valley Rural

A committee of concerned Scott Valley residents, water users and people who value the way of life ensured by the Scott Valley Area Plan and the Scott River Decree.

Cc.

Ray A. Haupt District 5 Supervisor Siskiyou County 530-925-0444 rhaupt@co.siskiyou.ca.us

Siskiyou County Planning Commission 806 South Main Street Yreka, CA 96097 planning@co.siskiyou.ca.us

Hailey Lang, Deputy Director Community Development Department County of Siskiyou 806 South Main Street Yreka, CA 96097 <u>hlang@co.siskiyou.ca.us</u> RE: Mount Hermon and Kidder Creek Orchard Camp 80% Expansion Application

Dear Mr. Jeff Fowle and other esteemed Siskiyou County Planning Commission Members,

On November 13, 1980, the Scott Valley Area Plan (SVAP) was adopted and has been a guiding document for the past four decades. Those who served to create the SVAP are still seen as heroes in the preservation of rural Northern California values and as foundational to the Scott Valley's limited growth. You now stand at cross roads and are being asked to make a similar historic decision about the fate of Scott Valley.

There is no need to rehash the hundreds of pages of information before you regarding this application that requests a massive expansion of a once locally run outdoor camp. We know that you appreciate and understand your fiduciary duty that you hold to your position on the Siskiyou County Planning Commission and that you value the body of laws established by the Siskiyou County General Plan, of which the Scott Valley Area Plan is an element. The General Plan is described on County of Siskiyou's website *"The General Plan is a community's blueprint for future development. It describes a community's development goals and policies. It also is the foundation for land use decisions made by the Planning Commission and Board of Supervisors."* The Scott Valley Area Plan comprehensively covers most aspects of anticipated growth however, the SVAP was written in 1980 and we are concerned that Mount Hermon/KCOC will exploit the older language in the document to circumvent the Plan's explicit desire to preserve Scott Valley rural character, agricultural economy and natural resources.

We would like to set aside all the other valid reasons why the Mount Hermon and Kidder Creek Orchard Camp (Mount Hermon/KCOC) defies the Scott Valley Area Plan (fire risk, noise, traffic) and focus on the most critical issue of all, the water. We stand before you as concerned Scott Valley citizens to ask you one question: Are you willing to give away crucial Scott Valley water to support this out-of-town commercial enterprise, knowing that all our neighbors, agricultural producers and Tribal members, are already struggling to find balance for the current use of water with our Valley?

Simply asked, how much of the water demands described in Mount Hermon/KCOC's application are going to be augmented by groundwater when the Barker Ditch goes dry? By Barker Ditch's own reporting, virtually no water was diverted in July, August and September in 2021. In the event that Mount Hermon/KCOC misrepresents their surface/groundwater availability and needs, how will the County address these discrepancies going forward? Given the fact that the Scott Valley Groundwater Management Plan (GSP) has identified no net increase in groundwater extraction as a primary management action, is the County prepared to adjust other existing water users' water use to make up any Mount Hermon/KCOC increases over their existing use? On September 21, 2022, similar to your predecessors, you have a monumental decision before you. Unless you are able clearly establish where Mount Hermon is getting its current and future water from, we don't feel you are at the liberty to give away more of Scott Valley water.

Sincerely, Keep Scott Valley Rural A committee of concerned Scott Valley residents, water users and people who value the way of life ensured by the Scott Valley Area Plan and the Scott River Decree.

From:	Felice Pace
To:	Rick Dean; Planning; Ray Haupt; Jeff Fowle
Subject:	Testimony for the hearing record: September 21, 2022 Siskiyou County Planning Commission Meeting
Date:	Monday, September 12, 2022 1:09:44 PM
Attachments:	Felice"s-signature-dark.png

### **Felice Pace**

28 Maple Road Klamath, Ca. 95548 707-954-6588 Unofelice@gmail.com

September 12, 2022

Siskiyou County Planning Commissioners via Richard J. Dean, Planning Director County of Siskiyou Community Development Department 806 South Main Street Yreka, CA 96097 530-841-2100 planning@co.siskiyou.ca.us

SUBJECT: Testimony for the hearing record: September 21, 2022 Siskiyou County Planning Commission consideration of proposed use permit and zone change for Mount Harmon's Kidder Creek Orchard Camp to expand the development four fold and transform it into a three season resort for adults with an associated youth camp.

Dear Planning Commissioners,

I submit this testimony on behalf of myself as a Scott Valley landowner and as Water Chair for the North Group Redwood Chapter of the Sierra Club. These comments summarize and supplement previous comments I submitted on the Draft EIR and partially recirculated Draft EIR and they incorporate those previous comments into this testimony by reference.

Comment #1:

It is important that you as commissioners understand that, contrary to the manner in which it has been portrayed by Mount Harmon's representatives, the proposal is not to expand the Kidder Creek Orchard Camp. Rather it is to surround the youth camp operation with an all age, all season, industrial scale recreation and retreat facility.

Comment #2:

The proposal would expand the facility to serve over 844 individuals, a five fold increase. The source of water for the proposed development would be primarily groundwater with surface water from Kidder Creek used mainly for the proposed seven acre lake but including lawn and landscape watering. If the zone change and use permit are granted, that means adding the equivalent water use of the towns of Etna and Fort Jones to an already strained ground and surface water system.

In this area, as in most of Scott Valley, surface water and groundwater are closely

interconnected. As a result, the proposed uses of Kidder Creek water and the proposed uses of groundwater are certain to increase the number of days Kidder Creek is dewatered in the vicinity of and downstream of the development and that would result in the unauthorized "take" of Coho and Chinook salmon, which are listed and candidate species respectively, pursuant to the California and federal Endangered Species Act. Therefore, if you grant the proposed zone change and use permit you will render Siskiyou County liable for the "take" of C-ESA and ESA listed species.

#### Comment 3:

Adding a major new water use in the Scott River Valley will likely require cutbacks in groundwater irrigation in order to achieve a groundwater plan that meets the requirements of SGMA, the Sustainable Groundwater Management Act. Furthermore, if the County does not order irrigation cutbacks via its GSP, the State Water Board will take over groundwater management and impose the irrigation cutbacks. In other words, if you approve the proposed zone change and use permit you will be forcing future cutbacks in irrigated agriculture. Do you want to be linked to such a decision?

#### Comment 4:

Adding a major new water use in Scott Valley will make it more difficult and require more time to achieve recovery of C-ESA/ESA listed salmon. Thus, your approval of the proposed development would guarantee that all users of water in the Scott River Basin are going to have to live with C-ESA/ESA restrictions and requirements for the indefinite future. Approval of the proposed project would also be a slap in the face to downstream tribes and to all those, both in the Scott River Basin and beyond, who have invested so much time and money working for the recovery of our salmon and the restoration of our watersheds.

#### Comment 5:

If you approve the proposed zone change and use permit, you will be dishonoring those local leaders who created the Scott Valley Area Plan as a way to accommodate reasonable residential development while keeping Scott Valley proper in agricultural uses. I had recently come to live in the Scott Valley when those leaders did their work. The Plan those leaders created has served us well; it has kept Scott Valley a rural place while allowing expansion of residential uses in the surrounding pines and foothills.

If you approve the proposed development and use plan, how will you and future commissioners be able to deny other entities proposing other similar size developments? In this way, approving the proposed project will open the barn door and will, I believe, eventually lead to the transformation of Scott Valley from a quiet rural agricultural area to the site of major recreational developments that will mainly serve non-residents. If you vote to open the barn door how will future commissioners be able to close it again? Please do not dishonor the memory of those leaders who gave us the Scott Valley Area Plan. Let's just stick to the Plan.

#### In Summary:

It does not make sense to approve a major new consumptive water use in the Scott Valley at a time when our main economic engine – irrigated agriculture – faces cutbacks in order to meet river flow, the needs of at-risk salmon and Sustainable Groundwater Management Act requirements. It does not make sense to grant a variance to the Scott Valley Area Plan because that will open the barn door to other major developments and result, sooner or later, in destroying the Scott Valley's rural character. Please do the right thing by past, current and future generations of Scott River Basin residents and vote to deny the requested zone change and use permit.

Thank you for the opportunity to comment. Please keep me informed of developments in the regulatory process for this proposed development.

Felice Pare 0

Felice Pace

September 13, 2022

To: Siskiyou County Planning Commissioners and Siskiyou County Community Development Department Staff

From: Freda Walker, Mailing Address: Box 468, Etna CA, 96027 Physical Address: 5425 South Kidder Loop, Etna, CA 96027 Email Address: fredawalkerw@gmail.com

RE: Kidder Creek Orchard Camp Z-14-01 and UP-11-15

I am a property owner on South Kidder Loop located off South Kidder Creek Road and I am opposed to the Mt. Hermon's Kidder Creek Orchard Camp Expansion and Zoning change. I have concerns regarding the application and the Revised EIR.

Issues:

- 1. Traffic Issues related to Safety and Air Quality:
  - a. While I have been riding my bike, I have tried to imagine 25, then 100, then 300, then 500 and then 1,800 vehicles on South Kidder Creek Road with me as I ride. How can there be no impact? This thinking defies logic and understanding. There is going to be impact that cannot be mitigated. Think about air quality. Currently I can detect fuel flumes when I encounter each vehicle that passes me as I ride. How can air quality be mitigated when the number of vehicles increases?
  - b. Every morning I have been riding my bike on South Kidder Creek Road that leads to KCOC. I ride going east towards Highway 3. What do I experience? There are not shoulders on this two-lane road. A few vehicles pass me going the same direction. I move over as close to the pavement edge as possible. Every car and truck that passes me moves totally into the opposite lane of the lane I am in. There are only two lanes, so what happens when there are many vehicles some in both lanes and there is a person riding their bike? How can this situation be safe for a vehicle driver or the biker? Seems this is an accident waiting to happen. How can the county approve an application that states this rural road can handle 1,500-1,800 vehicles without an impact?
  - c. Again, I ask: Will South Kidder Creek Road be a safe road for those of us who stroll along the road or walk our dogs, ride our bikes or horses on the road? Will wildlife be safe? How do all property owners enjoy rural living with increased traffic on the road?
- 2. Water consumption:
  - a. I was at the August 2022 Planning Commission meeting. I stayed to hear the afternoon session listening to the commissioners discuss the issues.
     Commissioner Jeff Fowle suggested the KCOC staff needed to review the water

decree for the property to find out if the water right was for Agriculture or recreational use. Per that suggestion I read the Scott River Decree. It states: The rights for the Barker Ditch include the following: domestic, stock watering, power purposes and irrigation. I did not see recreation listed. My question to the County Staff, Planning Commission and Board of Supervisors is: How can an application for a 7 acres pond be approved? I wonder how the 3 acres pond can be filled with Barker Ditch water? Additionally, there is not a right to store water for more than 30 days. There is no indication in the reporting of the Barker Ditch that water is being stored. As indicated by a planning commission member at the August PM Planning Commission session, the county does not have authority about Water rights and use. So, I wonder if the California Water Board knew of the information about the water right being for recreation and the storage of water. Does the County need to ask the water Board for an updated letter that takes into account the decree and actual use?

- b. Another water issue discussed: Thinking about the idea of KCOC camp closing and selling the 10 or so parcels. This scenario could result in 10 wells vs. one new well at the camp (as indicated in the application.) If this happened, there could be 10 wells vs. one new well for camp use. Let's say a residential well might serve a family of 5, so 10 wells could need to supply water for 50 persons. Would 10 residential wells really use more water than 844 or 622 persons? I did not hear or have seen any data that supports the idea that having one additional camp well would use less water than 10 residential wells.
- c. How much ground water is currently being used to maintain green lawns during hot summer months when other valley water users are asked to cut back on water consumption? It seems a draft or full EIR would consider and address this issue.
- 3. Scott Valley Area Plan:
  - a. I was at the August 2022 Planning Commission meeting. I stayed to hear the afternoon session listening to the commissioners discuss the issues.
     Commissioner Blair Hart made a statement that KCOC was close to Greenview, sort of implying that being "close" meant that the application was not in violation of a section of the SVAP. KCOC might seem close but is not in the town of Greenview. In fact, KCOC has an Etna, CA address with a zip code of 96027.

Although, I support KCOC mission I do not support approval of the current application. Do not approve the KCOC expansion application.

Thanks for your consideration. Freda Walker